

A Program of the Georgia Forestry Commission with support from the U.S. Forest Service

Community Wildfire Protection Plan *An Action Plan for Wildfire Mitigation and Conservation of Natural Resources*

Harris County



April 2018

The following report is a collaborative effort between various entities. The representatives listed below comprise the core decision-making team responsible for this report and mutually agree on the plan's contents.

County Representative(s):

Name	Harry Lange, Chairman, Board of Commissioners				
Address	104 N College St., Hamilton Ga. 31811				
Phone Number	706-628-4958				
Signature					
Name	Susan Andrews, Vice Chairman, Board of Commissioners				
Address	104 N College St., Hamilton Ga. 31811				
Phone Number 706-628-4958					
Signature					

Local Fire Department Representative(s):

Name	Jack McClung, Fire Chief					
Address	9907 Ga. Hwy 116, Hamilton Ga. 31811					
Phone Number	706-628-7161					
Signature						
-						
Name	Monty Davis, EMA Director					
Address	9907 Ga. Hwy 116, Hamilton Ga. 31811					
Phone Number	706-628-7161					
Signature						
Local Georgia Forestr	y Commission Representative(s):					
Name	Alfred Lucas, Chief Ranger					
Address	608 Ga. Hwy 36, Waverly Hall Ga. 31831					
Phone Number	706-582-3996					
Signature						
Name	Mike Dean/ Ranger 2					
Address	608 Ga. Hwy 36 Waverly Hall Ga. 31831					
Phone Number	706-582-3996					
Signature						
Name	Beryl Budd, Wildfire Prevention Specialist					
Address	PO Box 26, Newborn, Ga. 30056					
Phone Number	404-357-0827					
Signature						

PLAN CONTENTS

I. Objectives of the CWPP	4
II. Community Background and Wildfire History	5
III. County Base Maps	11
IV. Wildland Urban Interface & Risk Summary	.14
V. Community Wildfire Risk Assessment & Risk Hazard Maps	18
VI. Mitigation Recommendations	. 23
VII. Action Plan	27
VIII. Grant Funding & Mitigation Assistance	31
IX. Glossary	.32
X. Sources of Information	.34

Appended Documents:

Harris County Southern Wildfire Risk Assessment Summary Report (SWRA)

I. OBJECTIVE OF THE CWPP

There are several great reasons to develop a Community Wildfire Protection Plan (CWPP). First and foremost, a successful Community Wildfire Protection Plan provides a community with a set of objectives and actions specifically designed to address the threat of wildfire. These objectives and actions can help:

- Enhance public safety
- Improve community sustainability
- Protect ecosystem health
- Raise public awareness of wildfire hazards and wildfire risk
- Educate landowners on how to reduce home ignitability
- · Build and improve collaboration at multiple levels

A Community Wildfire Protection Plan is a critical tool required to obtain hazard mitigation grants through the National Fire Plan, FEMA mitigation grants and other national funding sources. Under the Healthy Forest Restoration Act (HFRA) of 2003, communities that seek grants from the federal government for hazardous fuels reduction work are required to prepare a Community Wildfire Protection Plan. The minimum requirements for a Community Wildfire Protection Plan as described in the HFRA are:

- Collaboration: A Community Wildfire Protection Plan must be collaboratively developed by local and state government representatives, in consultation with federal agencies* and other interested parties.
- Prioritized Fuel Reduction: A Community Wildfire Protection Plan must identify and prioritize areas for hazardous fuel reduction treatments and recommend the types and methods of treatment that will protect one or more at-risk communities and essential infrastructure.
- Treatment of Structural ignitability: A Community Wildfire Protection Plan must recommend measures that homeowners and communities can take to reduce the ignitability of structures throughout the area addressed by the plan.

This plan should become a working document that is shared by local, state, and federal agencies that will use it to accomplish common goals. An agreed-upon schedule for meeting to review accomplishments, solve problems, and plan for the future should extend beyond the scope of this plan. Without this follow up this plan will have limited value.

II. COMMUNITY & WILDFIRE HISTORY



Harris County, in west central Georgia on the Alabama border, is the state's seventy-second county. Created in 1827 from parts of Muscogee and Troup counties, it was named after attorney and former Savannah mayor Charles Harris, the son-in-law of Lachlan McIntosh, a Revolutionary War (1775-83) patriot.

The 464 square miles that make up Harris County were part of Creek Indian holdings until the Treaty of Indian Springs in 1825. The first white settlers arrived soon after the forced removal of the Indians to take advantage of the state's land lotteries. The first to arrive were east Georgians, followed by settlers from Pennsylvania, Virginia, and the Carolinas.

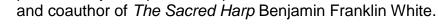
Hamilton, the county seat, was incorporated in 1828. Although the courthouse dates to 1908, it has been extensively rehabilitated and was enhanced with an annex in 1998. Other incorporated communities in the county are Pine Mountain, Shiloh, and Waverly Hall. (The name "Waverly Hall" was inspired by the estate in Sir Walter Scott's novels.) Pine Mountain serves as the gateway to Callaway Gardens and to places associated with U.S. president Franklin D. Roosevelt's visits to the area, such as Warm Springs in neighboring Meriwether County.



Harris County Courthouse

Early settlers relied on farming for their income, but manufacturing is now the largest employment category in the county. Among the major employers in Harris County today are Cagle's and Callaway Gardens.

Notable persons who have lived in Harris County include science fiction writer Michael Bishop, Callaway Gardens founder Cason Jewell Callaway, U.S. congressman Hopkins Holsey, composer and pianist Thomas "Blind Tom" Wiggins,





Wild Animal Safari

Points of interest in the county include Butts Mill Farm, a reconstructed 1830s gristmill and farm offering horseback riding to visitors; Callaway Gardens, which covers 14,000 acres of gardens and lakes on reclaimed land; Franklin D. Roosevelt State Park, which offers outdoor sporting activities and picnic areas; Wild Animal Safari, a 500-acre drive-through wild-animal park; and several lakes, including the 5,850-acre Lake Harding, which offers

boating, water skiing, and fishing to visitors. Part of the lake's 156 miles of shoreline helps form the western border of the county.

According to the 2000 U.S. census, the population of Harris County is 23,695 (78.4 percent white, 19.5 percent black, and 1.1 percent Hispanic), a 33.2 percent increase since 1990.

Wildfire History

Wildland fire has not been a serious problem in Harris County when compared to the rest of the state. With the exception of FY 2009, most fires were around or below the statewide averages. Thus far in FY 2018 (July 2017 thru June 2018) there have been 10 fires that burned 75.77 acres for an average size of 7.58 acres. This low number falls in line with typically low numbers statewide during this year of normal to above average rainfall. During this same period the statewide average is 5.12 acres.

The following table outlines fire activity in Harris County for fiscal year 2017. The major cause was debris burning accounting for about 50% of these wildfires. On the following pages 7-10 is wildfire data for Harris County for the preceding 10 years (FY 2007 thru FY 2016). This data includes fire and acreage numbers, averages, causes, and occurrence maps.

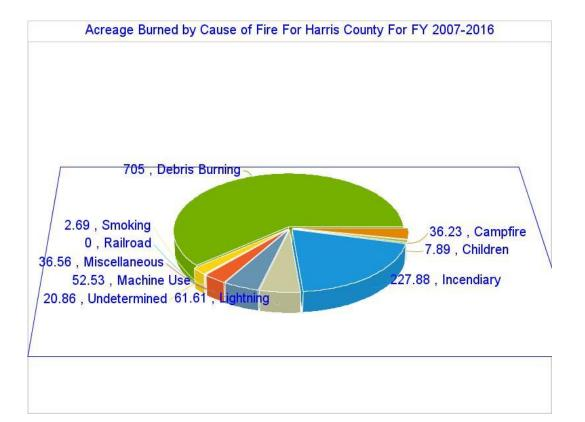
Cause	Fires	Acres	Fires 5 Yr Avg	Acres 5 Yr Avg
Campfire	1	6.59	1.40	4.98
<u>Children</u>	0	0.00	0.80	2.40
Debris: Ag Fields, Pastures, Orchards, Etc	1	11.28	0.40	2.50
Debris: Construction Land Clearing	0	0.00	1.00	2.10
Debris: Escaped Prescribed Burn	3	17.61	3.20	27.79
Debris: Household Garbage	0	0.00	0.20	0.29
Debris: Other	1	4.00	0.40	1.92
Debris: Residential, Leafpiles, Yard, Etc	1	0.14	1.80	2.56
Debris: Site Prep - Forestry Related	1	2.11	0.60	1.53
Incendiary	0	0.00	1.00	2.03
Lightning	0	0.00	1.20	2.33
Machine Use	1	1.25	2.60	5.32
Miscellaneous: Cutting/Welding/Grinding	0	0.00	0.20	0.50
Miscellaneous: Firearms/Ammunition	1	3.14	0.20	0.63
Miscellaneous: Other	0	0.00	0.60	0.34
Miscellaneous: Power lines/Electric fences	0	0.00	1.00	3.22
Miscellaneous: Structure/Vehicle Fires	2	0.26	1.20	1.25
Miscellaneous: Woodstove Ashes	1	0.55	1.00	2.28
Undetermined	2	41.02	1.60	12.62
Totals for County: Harris Year: 2017	15	87.95	20.40	76

	Acreage Burned /Number of Fires For Harris County For FY 2007-2016					
Year	Acreage Burned	Number of Fires	Average Size	Statewide Average Size		
2007	377.90	45	8.40	18.64		
2008	104.42	34	3.07	4.56		
2009	114.87	18	6.38	3.90		
2010	41.89	11	3.81	3.93		
2011	203.19	33	6.16	17.56		
2012	25.53	18	1.42	5.08		
2013	82.37	27	3.05	4.53		
2014	125.20	25	5.01	5.02		
2015	30.04	15	2.00	4.42		
2016	45.84	14	3.27	6.29		

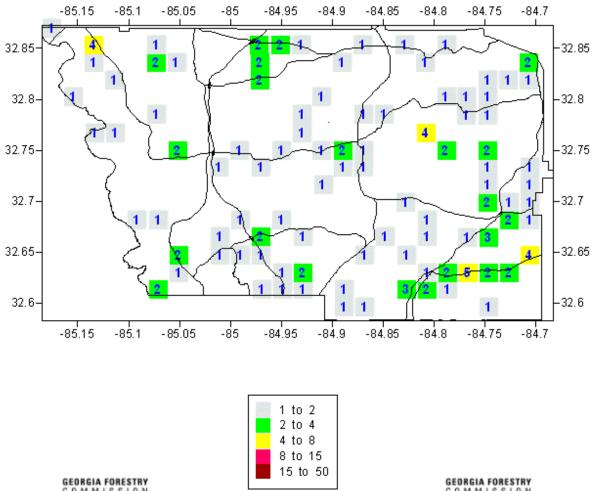
Acreage Burned /Number of Fires by Fire Cause For Harris County For FY 2007-2016					
Fire Cause	Number of Fires				
Campfire	36.23	9			
Children	7.89	4			
Debris Burning	705.00	125			
Incendiary	227.88	36			
Lightning	61.61	16			
MachineUse	52.53	26			
Miscellaneous	36.56	17			
Railroad	0.00	0			
Smoking	2.69	2			
Undetermined	20.86	5			
Total	240				

Year	Campfire		Debris Burning		r	<u> </u>		Railroad	Smoking
2007	1	1	21	14	4	3	1	0	0
2008	1	0	22	4	3	4	0	0	0
2009	0	0	12	1	2	2	0	0	1
2010	2	0	7	1	0	1	0	0	0
2011	0	0	22	4	2	1	3	0	1
2012	0	1	5	6	1	4	1	0	0
2013	4	0	15	2	0	2	4	0	0
2014	1	1	8	3	0	7	5	0	0
2015	0	1	5	1	0	2	6	0	0
2016	0	0	8	0	4	0	2	0	0

Number of Fires by Cause for Harris County for FY 2007 to 2016



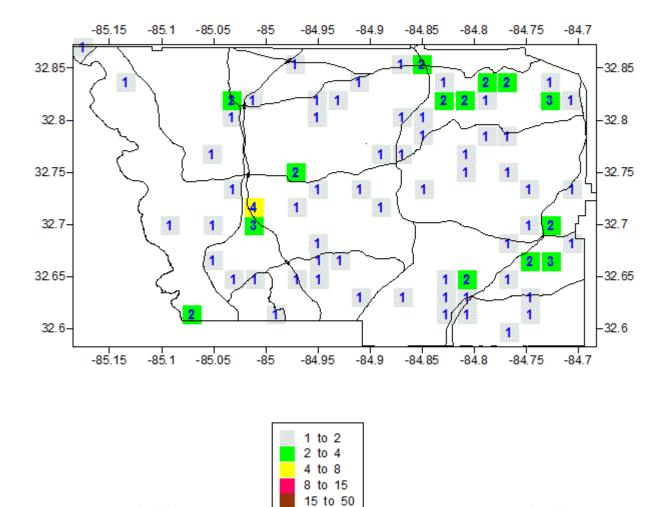
Fire Occurrence Map for Harris County for Fiscal Year 2007-2011







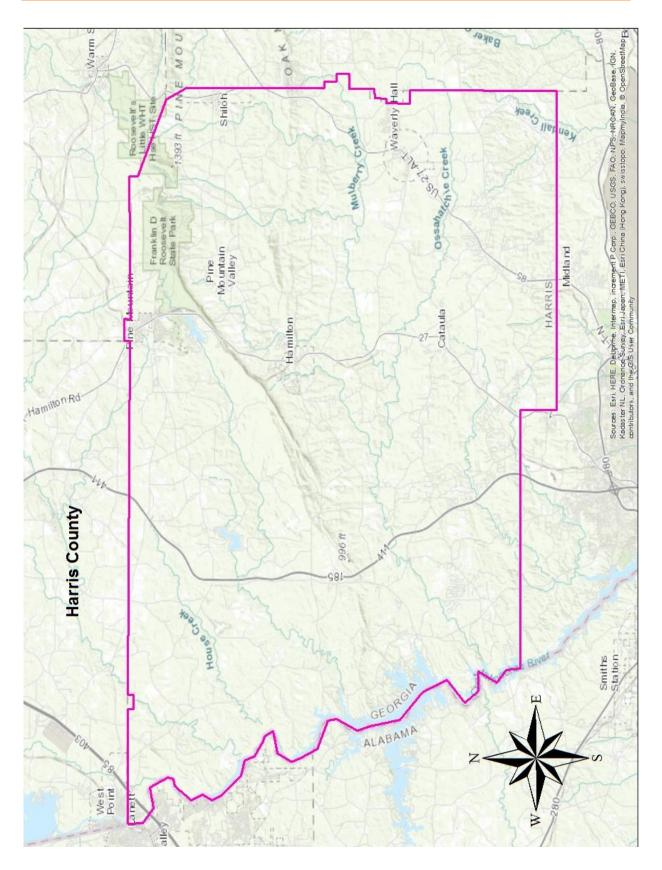
Fire Occurrence Map for Harris County for Fiscal Year 2012-2016

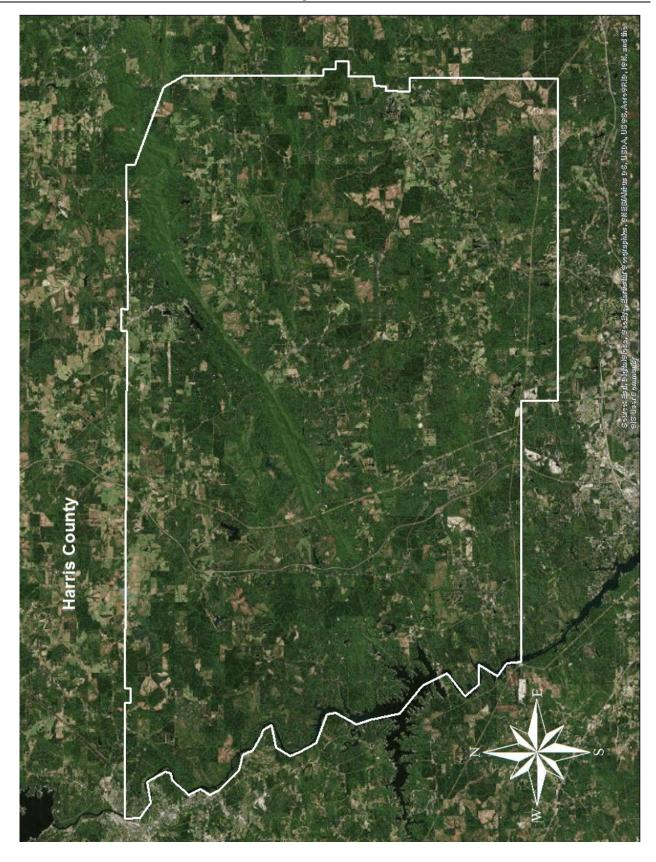


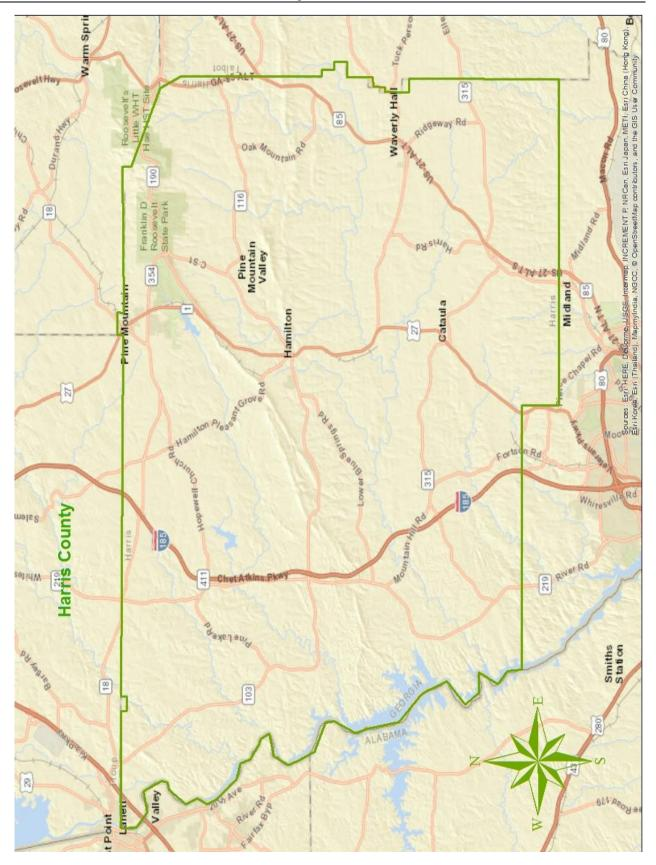




III. COUNTY BASE MAPS







IV. WILDLAND URBAN INTERFACE (WUI) & AND RISK SUMMARY

There are many definitions of the Wildland-Urban Interface (WUI), however from a fire management perspective it is commonly defined as an area where structures and other human development meet or intermingles with undeveloped wildland or vegetative fuels. As fire is dependent on a certain set of conditions, the National Wildfire Coordinating Group has defined the wildland-urban interface as a set of conditions that exists in or near areas of wildland fuels, regardless of ownership. This set of conditions includes type of vegetation, building construction, accessibility, lot size, topography and other factors such as weather and humidity. When these conditions are present in certain combinations, they make some communities more vulnerable to wildfire damage than others. This "set of conditions" method is perhaps the best way to define wildland-urban interface areas when planning for wildfire prevention, mitigation, and protection activities.

There are three major categories of wildland-urban interface. Depending on the set of conditions present, any of these areas may be at risk from wildfire. A wildfire risk assessment can determine the level of risk.

1. "**Boundary**" wildland-urban interface is characterized by areas of development where homes, especially new subdivisions, press against public and private wildlands, such as private or commercial forest land or public forests or parks. This is the classic type of wildland-urban interface, with a clearly defined boundary between the suburban fringe and the rural countryside.

2. "Intermix" wildland-urban interface areas are places where improved property and/or structures are scattered and interspersed in wildland areas. These may be isolated rural homes or an area that is just beginning to go through the transition from rural to urban land use.

3. "Island" wildland-urban interface, also called occluded interface, are areas of wildland within predominately urban or suburban areas. As cities or subdivisions grow, islands of undeveloped land may remain, creating remnant forests. Sometimes these remnants exist as parks, or as land that cannot be developed due to site limitations, such as wetlands.

Harris County is typical of a County in the Southeastern United States in that it contains areas of both boundary and intermix WUI. Proximity to a large metropolitan with and continuous development results in communities near extensive unbroken wildland fuel and also sited such that wildland fuels are present within the community. Development is not as rapid as counties more near to large metropolitan areas however, development on the border with Muscogee County shows the influence of the metropolitan area of Columbus.

Wildland Urban Interface Hazards

Firefighters in the wildland urban interface may encounter hazards other than the fire itself, such as hazardous materials, utility lines and poor access.

- Hazardous Materials
 - Common chemicals used around the home may be a direct hazard to firefighters from flammability, explosion potential and/or vapors or offgassing. Such chemicals include paint, varnish and other flammable liquids; fertilizer; pesticides; cleansers; aerosol cans, fireworks, batteries and ammunition. In addition, some common household products such as plastics may give off very toxic fumes when they burn. Stay OUT of the smoke from burning structures and any unknown sources such as trash piles.
- Illicit Activities
 - Marijuana plantations or drug production labs may be found in wildland urban interface areas. Extremely hazardous materials such as propane tanks and flammable/toxic chemicals may be encountered, as well as booby traps.
- Propane tanks
 - Both large (household size) and small (gas grill size) liquefied propane gas (LPG) tanks can present hazards to firefighters, including explosion. See the "LPG Tank Hazards" discussion for details.
- Utility lines
 - Utility lines may be located above and below ground and may be cut or damaged by tools or equipment. Don't spray water on utility lines or boxes.
- Septic tanks and fields
 - Below-ground structures may not be readily apparent and may not support the weight of engines or other apparatus.

New construction materials

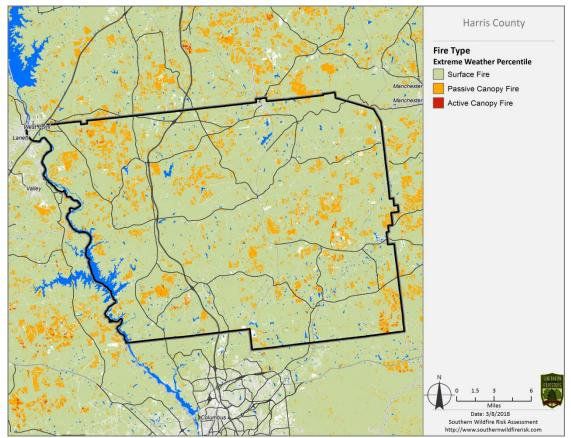
- Many new construction materials have comparatively low melting points and may "off-gas" extremely hazardous vapors. Plastic decking materials that resemble wood are becoming more common and may begin softening and losing structural strength at 180° F, though they normally do not sustain combustion once direct flame is removed. However, if they continue to burn they exhibit the characteristics of flammable liquids.
- Pets and livestock
 - Pets and livestock may be left when residents evacuate and will likely be highly stressed, making them more inclined to bite and kick. Firefighters should not put themselves at risk to rescue pets or livestock.
- Evacuation occurring
 - Firefighters may be taking structural protection actions while evacuations of residents are occurring. Be very cautious of people driving erratically. Distraught residents may refuse to leave their property, and firefighters may need to disengage from fighting fire to contact law enforcement officers for assistance. In most jurisdictions firefighters do not have the authority to force evacuations. Firefighters should not put themselves at risk trying to protect someone who will not evacuate!
- Limited access
 - Narrow one-lane roads with no turn-around room, inadequate or poorly maintained bridges and culverts are frequently found in wildland urban interface areas. Access should be sized-up and an evacuation plan for all emergency personnel should be developed.



Dead end roads with no turn around or outlet can make access for firefighters and homeowner evacuation difficult.

Risk Summary

Following an initial meeting with County officials on 5/27/09 and a follow up meeting with Fire dept. personnel on 6/17/09, assessments were made of communities at risk in Harris County. Areas designated for assessment were based on guidelines from Georgia Forestry Commission CWPP specialist Carl Melear. The Communities at Risk layer from the Southern Fire Risk Assessment System (SFRAS) was provided to local fire response personnel for guidance and their local knowledge was requested to decide where assessments would be made. Assessments were made using the Georgia Forestry Commission Form 140 for wildland community fire risk assessment. In all 31 communities were assessed. These areas were mostly evenly distributed over the county. Three (3) communities were designated as in the extreme risk category, two (2) were designed as high, twenty (20) were moderate, and six (6) were at low risk. These communities are listed in a spreadsheet entitled 'Risk Summary for Communities at Risk Harris County Georgia' which is located in the appendix of this plan. This spreadsheet lists each community by name, a map number that corresponds to the community location on all maps, the overall score from the risk assessment, the approximate acreage and number of homes, the risk category, approximate coordinate location, fire dept. jurisdiction, and the presence or absence of the community in the Southern Fire Risk Assessment System.

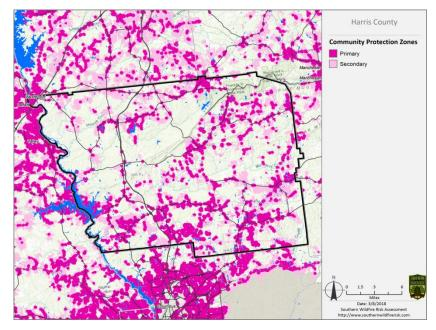


Fire Type map from the Harris County SWRA. Based on satellite imagery of ground fuels this map shows areas where potential canopy fires could easily occur in the County.

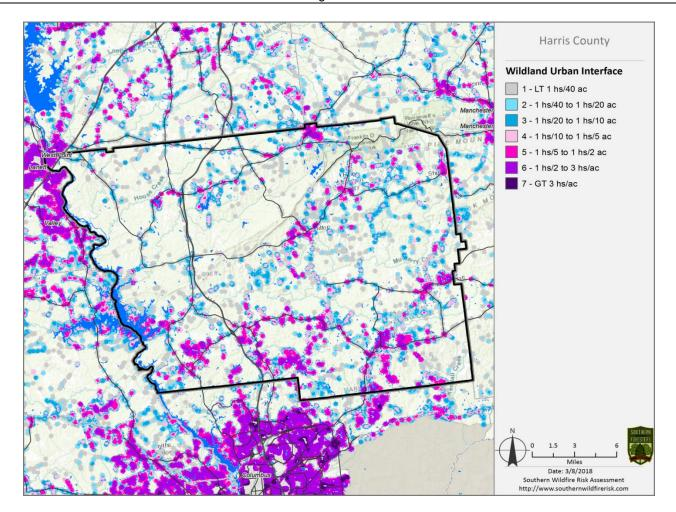
V. SOUTHERN WILDFIRE RISK ASSESSMENT & RISK HAZARD MAPS

The Southern Wildfire Risk Assessment tool, developed by the Southern Group of State Foresters, was released to the public in July 2014. This tool allows users of the Professional Viewer application of the Southern Wildfire Risk Assessment (SWRA) web Portal (SouthWRAP) to define a specific project area and summarize wildfire related information for this area. A detailed risk summary report is generated using a set of predefined map products developed by the Southern Wildfire Risk Assessment project which have been summarized explicitly for the user defined project area. A risk assessment summary was generated for Harris County. The SouthWRAP (SWRA) products included in this report are designed to provide the information needed to support the following key priorities:

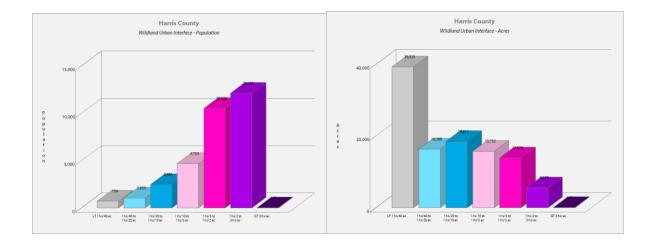
- Identify areas that are most prone to wildfire
- Identify areas that may require additional tactical planning, specifically related to mitigation projects and Community Wildfire Protection Planning
- Provide the information necessary to justify resource, budget and funding requests
- Allow agencies to work together to better define priorities and improve emergency response, particularly across jurisdictional boundaries
- Define wildland communities and identify the risk to those communities
- Increase communication and outreach with local residents and the public to create awareness and address community priorities and needs
- Plan for response and suppression resource needs
- Plan and prioritize hazardous fuel treatment programs

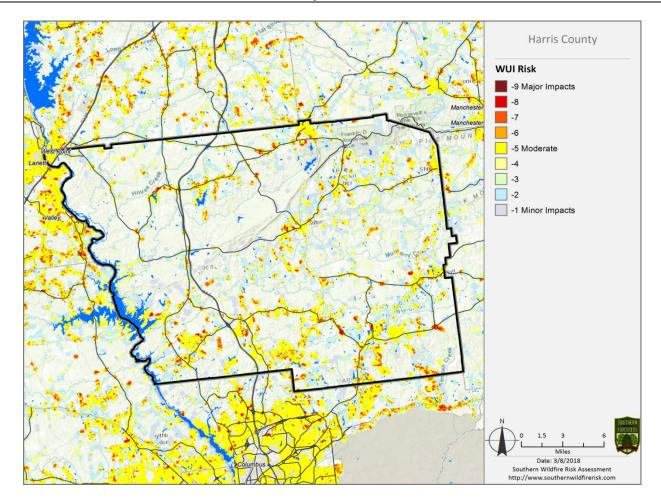


Community Protection Zones map from the Harris County SWRA

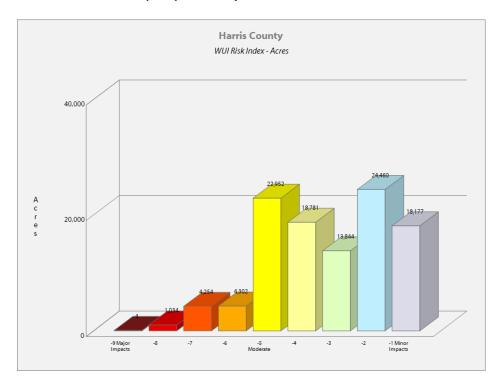


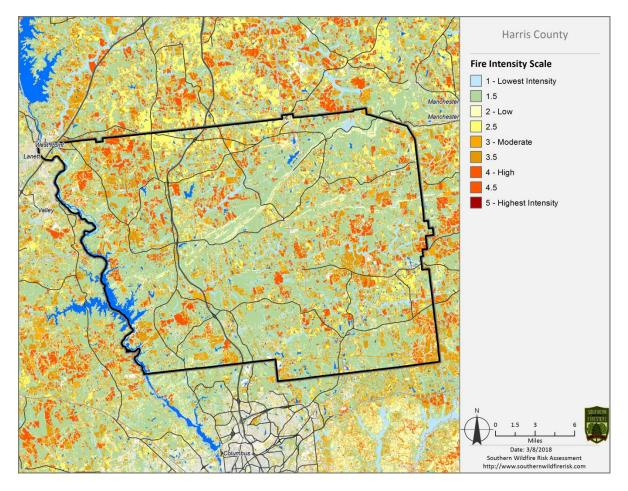
Above: Wildland Urban Interface (WUI) map Below: WUI Population (left) WUI Acres (right)



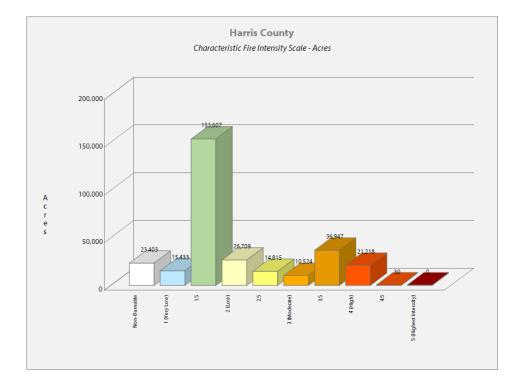


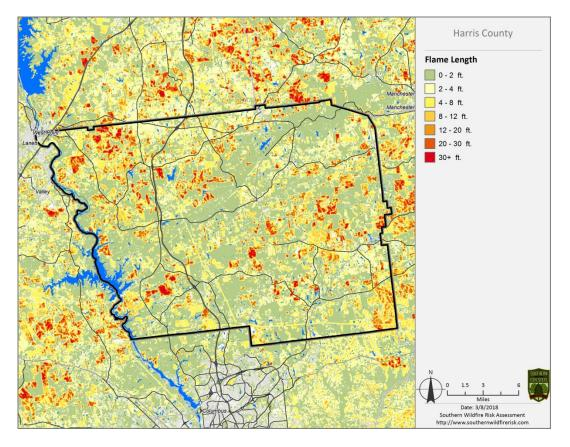
Above: Wildland Urban Interface (WUI) Risk map Below: WUI Risk Index - Acres



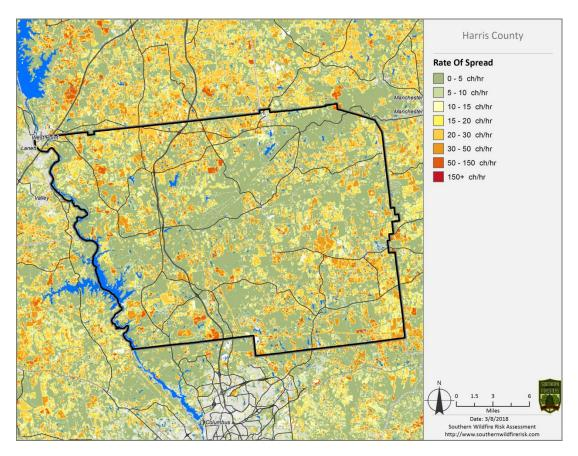


Above: Fire intensity Scale map Below: Fire intensity Scale - Acres





Above: Flame Length map Below: Rate of Spread map



VI. MITIGATION RECOMMENDATIONS

Executive Summary

As Central Georgia continues to see increased growth from other areas seeking less crowded and warmer climes, new development will occur more frequently on forest and wildland areas. The County will have an opportunity to significantly influence the wildland fire safety of new developments. It is important that new development be planned and constructed to provide for public safety in the event of a wildland fire emergency.

Over the past 20 years, much has been learned about how and why homes burn during wildland fire emergencies. Perhaps most importantly, case histories and research have shown that even in the most severe circumstances, wildland fire disasters can be avoided. Homes can be designed, built and maintained to withstand a wildfire even in the absence of fire services on the scene. The national Firewise Communities program is a national awareness initiative to help people understand that they don't have to be victims in a wildfire emergency. The National Fire Protection Association has produced two standards for reference: NFPA 1144 Standard for Reducing Structure Ignition Hazards from Wildland Fire. 2008 Edition and NFPA 1141 Standard for Fire Protection Infrastructure for Land Development in Suburban and Rural Areas.

The International Wildland Interface Code (IWUIC) was developed in 2012. Georgia adopted the Code in 2014 for counties to utilize in developing local zoning in high risk areas. When new developments are built in the Wildland/Urban Interface, a number of public safety challenges may be created for the local fire services: (1) the water supply in the immediate areas may be inadequate for fire suppression; (2) if the Development is in an outlying area, there may be a longer response time for emergency services; (3) in a wildfire emergency, the access road(s) may need to simultaneously support evacuation of residents and the arrival of emergency vehicles; and (4) when wildland fire disasters strike, many structures may be involved simultaneously, quickly exceeding the capability of even the best equipped fire departments.

The following recommendations were developed by the Harris County CWPP Core team as a result of surveying and assessing fuels and structures and by conducting meetings and interviews with county and city officials. A priority order was determined based on which mitigation projects would best reduce the hazard of wildfire in the assessment area.

Primary Protection for Community and Its Essential Infrastructure				
Treatment Area Treatment Types Treatment Method(s)				
1. All Structures	Create minimum of 30-feet of defensible space**	Trim shrubs and vines to 30 feet from structures, trim overhanging limbs, replace flammable plants near homes with less flammable varieties, remove vegetation around chimneys.		

Proposed Community Hazard and Structural Ignitability Reduction Priorities

2. Applicable Structures	Reduce structural ignitability**	Clean flammable vegetative material from roofs and gutters, store firewood appropriately, install skirting around raised structures, store water hoses for ready access, and replace pine straw and mulch around plantings with less flammable landscaping materials.
 Community Clean- up Day 	Cutting, mowing, pruning**	Cut, prune, and mow vegetation in shared community spaces.
4. Driveway Access	Culvert installation	See that adequate lengths of culverts are installed to allow emergency vehicle access.
5. Road Access	Identify needed road improvements	As roads are upgraded, widen to minimum standards with at least 50 foot diameter cul de sacs or turn arounds.
Proposed Community	Wildland Fuel Reduct	ion Priorities
Treatment Area	Treatment Types	Treatment Method(s)
		Encourage prescribed burning for private landowners and industrial timberlands particularly adjacent to residential areas.
1. Adjacent WUI Lands	Reduce hazardous fuels	Use mowing equipment for mastication and fuel reduction in areas where prescribed burning in not practical. GFC and private contractors can provide these services.
		Seek grant for WUI mitigation work.
2. Railroad Corridors	Reduce hazardous fuels	Encourage railroads to better maintain their ROW eliminating brush and grass through herbicide and mowing. Maintain firebreaks along ROW adjacent to residential areas.
3. Existing Fire Lines	Reduce hazardous fuels	Clean and re-harrow existing lines.

Proposed Improved Co	ommunity Wildland Fi	re Response Priorities
1. Water Sources	Dry Hydrants	Inspect, maintain and improve access to existing dry hydrants. Add signage along road to mark the hydrants. Locate additional dry hydrants as needed.
2. Fire Stations	Equipment	Wildland hand tools. Lightweight Wildland PPE Gear. Investigate need for "brush" trucks near communities at risk.
3. Water Sources	Drafting equipment	Investigate need for additional drafting pumps.
4. Personnel	Training	Obtain Wildland Fire Suppression training for fire personnel to include S130, S190, and S215. Ready Set Go training.
**Actions to be ta	ken by homeowners ar	nd community stakeholders

Proposed Education and Outreach Priorities

1. Conduct "How to Have a Firewise Home" Workshop for County Residents

Set up and conduct a workshop for homeowners that teach the principles of making homes and properties safe from wildfire. Topics for discussion include defensible space, landscaping, building construction, etc. Workshop will be scheduled for evenings or weekends when most homeowners are available and advertised through local media outlets.

Distribute materials promoting Firewise practices and planning through local community and governmental meetings.

2. Conduct "Firewise" Workshop for Community Leaders

Arrange for GFC Firewise Coordinator to work with local community leaders and governmental officials on the importance of "Firewise Planning" in developing ordinances and codes as the county as the need arises. Identified "communities-at-risk" should be sought after for inclusion in the National Firewise Communities Program.

3. Spring Clean-up Event (National Wildfire Preparedness Day – 1st Sat. in May)

Conduct clean-up event every spring involving the Georgia Forestry Commission, Harris County Fire Departments, and local residence of rural Harris County. Set up information table with educational materials and refreshments. Initiate the event with a morning briefing by GFC Firewise coordinator and local fire officials detailing plans for the day and safety precautions. Activities to include the following:

- Clean flammable vegetative material from roofs and gutters
- Trim shrubs and vines to 30 feet away from structures
- Trim overhanging limbs
- Clean hazardous or flammable debris from adjacent properties

4. Informational Packets

Develop and distribute informational packets to be distributed by realtors and insurance agents. Included in the packets are the following:

- Be Firewise Around Your Home
- Firewise Guide to Landscape and Construction
- Firewise Communities USA program materials
- Fire Adapted Community materials
- Ready Set Go brochures

5. Wildfire Protection Display

Create and exhibit a display for the general public at the local events. Display can be independent or combined with the Georgia Forestry Commission display.

6. Press

Invite the local and regional news media to community "Firewise" functions for news coverage and regularly submit press releases documenting wildfire risk improvements in Harris County. Utilized radio and social media to reach new audiences.

VII. ACTION PLAN

=

Community and Structural Ignitability Reduction

Project	Responsible Agency	Method	Estimated Duration	Effective Dates
Improve defensible space in communities at risk to meet Firewise standards.	Harris County Fire Services and Georgia Forestry Commission	Conduct training at public meetings in communities at risk or through individual inspection	ongoing	2018 annually
Identify access problems in communities at risk.	Harris County Fire Services and Georgia Forestry Commission	Each response station should identify problems within their response area	ongoing	2018 annually
Identify structural ignitability concerns in communities at risk to meet Firewise standards.	Harris County Fire Services and Georgia Forestry Commission	Conduct training during the public meeting when defensible space is addressed or at the time when individual inspections are conducted	2 years	2018-2019
Identify and resolve problems with codes, covenants, and ordinances.	Harris County Fire services, GFC, Leaders of Homeowners associations and EMA Director	Examine and resolve problems which negatively influence wildland suppression. Guidance for fire conscious development can be found in NFPA 1141 at <u>www.nfpa.org</u>	2 years	2018-2019

Wildland Fuel Reduction or Modification

Project	Responsible Agency	Method	Estimated Duration	Effective Dates
Identify prescribed burning projects near Communities at Risk	Georgia Forestry Commission and Harris County Fire Services	Concentrate on Communities in proximity to plantation pine or natural pine stands that are west or north of the communities.	ongoing	winter 2018 then every third year
Install and maintain permanent firebreaks near Communities at Risk	Georgia Forestry Commission and Harris County Fire Services	Determine communities where burning is not desired or can be conducted safely. Locate, install, and maintain permanent firebreaks and make their locations known to all response agencies.	ongoing	Initiate as determination is made and continue as opportunities are found.
Provide assistance to communities at risk during periods of increased burning activity	Harris County Fire Services	Provide a common burning area inside or adjacent to communities where citizens can safely burn debris on specific days supported by local fire services	ongoing	Fall/winter 2018 repeated in succeeding years
Provide assistance to communities with alternates to burning	Georgia Forestry Commission	Through grant acquisition or by using local funds, acquire a small chipper which could be loaned to communities (could be used on the same day as burn assistance)	ongoing	Fall/winter 2018 and in succeeding years

Improvements to Capabilities of Wildland Response agencies

Project	Responsibl e Agency	Method	Estimated Duration	Effective Dates
Provide support to individuals interested or skilled in wildland areas in regard to enhanced training	Georgia Forestry Commissio n	Supported by the Americus District Training officer, Chief Ranger Lucas should coordinate with Harris Fire Services to locate individuals with skills or interests to improve training or qualification to fill ICS positions on the District Type 3 organization	ongoing	2018 and beyond
Identify needs for training and qualification of wildland responders	Georgia Forestry Commission and Harris County Fire Chief	Supported by the District Training officer, Chief Ranger Lucas and Fire Chief McClung should examine training records of all wildland responders to insure all are FFT2 or Georgia Basic wildland certified.	ongoing	2018 and beyond
Identify equipment needs and acquire wildland equipment for County and State wildland responders to insure all wildland equipment meets NWCG standards.	Georgia Forestry Commission and Harris County Fire Services	Chief Ranger Lucas and Fire Chief McClung should inventory present wildland equipment and PPE identify needs and acquire needed material through local or grant funding	ongoing	2018 and beyond

Public Education and Outreach							
Project	Responsible Agency	Method	Estimated Duration	Effective Dates			
Achieve Firewise USA status for Communities at Risk	Georgia Forestry Commission and Harris County Fire Service	Consider one of the high risk communities for certification as a Firewise USA certified community. Should this be realized it would serve as a model for other communities that would follow.	Ongoing	2018 and beyond			
Notification of Communities at Risk regarding risk of wildland fire hazard and during periods of high to extreme fire danger.	Georgia Forestry Commission and Harris County Fire Services	Use PSA's in local newspapers and local radio stations. Utilize Firewise displays in local post offices and banks. Seek use of local EMC newsletter for Firewise message. Create poster sized notices for use in common public places (stores post offices etc. adjacent to high hazard areas advising residents about the hazard and how to protect themselves and their property. Distribute public notices concerning Firewise at local sporting events and other public gatherings. Utilize social media.	Ongoing	2018 and beyond			
Improve public knowledge regarding Firewise principles	Georgia Forestry Commission and Harris County Fire Services	Acquire a Firewise display to be retained by the Georgia Forestry Commission. This display could be loaned to fire response stations for training of people in communities in their response areas. Firewise brochures should be provided to the building permit office for distribution.	Ongoing	January 2010 and beyond			

VIII. MITIGATION ASSISTANCE & GRANT FUNDING

Community Protection Grant: US Forest Service sponsored prescribed fire program. Communities with "at-risk" properties that lie within ten miles of a National Forest, National Park Service or Bureau of Land Management tracts may apply with the Georgia Forestry Commission to have their land prescribe burned free-of-charge. Forest mastication, where it is practical with Georgia Forestry Commission equipment, is also available under this grant program.

FEMA Mitigation Policy MRR-2-08-01: through GEMA – Hazard Mitigation Grant Program (HMGP) and Pre-Disaster Mitigation Program (PDM).

- 1. To provide technical and financial assistance to local governments to assist in the implementation of long term, cost effective hazard mitigation accomplishments.
- 2. This policy addresses wildfire mitigation for the purpose of reducing the threat to all-risk structures through creating defensible space, structural protection through the application of ignition resistant construction and limited hazardous fuel reduction to protect life and property.
- 3. With a completed registered plan (addendum to the State Plan) counties can apply for pre-mitigation funding. They will also be eligible for HMGP funding if the county is declared under a wildfire disaster.

Georgia Forestry Commission: Plowing and prescribed burning assistance, as well as forest mastication, can be obtained from the GFC as a low-cost option for mitigation efforts.

The Georgia Forestry Commission Firewise Community Mitigation Assistance Grants – Nationally recognized Firewise Communities can receive up to \$5000 grants to help address potential wildfire risk reduction projects. Grant submission can be made through local Georgia Forestry Commission offices or your Regional Wildfire Prevention Specialist.

<u>The International Association of Fire Chiefs (IAFC)</u> and <u>American International Group</u>, <u>Inc. (AIG)</u> offer grants to assist local fire departments in establishing or enhancing their community fuels mitigation programs while educating members of the community about community wildfire readiness and encouraging personal action. **IX. GLOSSARY**

Community-At-Risk – A group of two or more structures whose proximity to forested or wildland areas places homes and residents at some degree of risk.

Critical Facilities – Buildings, structures or other parts of the community infrastructure that require special protection from an approaching wildfire.

CWPP – The Community Wildfire Protection Plan.

Defensible Space – The immediate landscaped area around a structure (usually a minimum of 30 ft.) kept "lean, clean and green" to prevent an approaching wildfire from igniting the structure.

Dry Hydrant - A non-pressurized pipe system permanently installed in existing lakes, ponds and streams that provides a suction supply of water to a fire department tank truck.

FEMA – The Federal Emergency Management Agency whose mission is to support our citizens and first responders to ensure that as a nation we work together to build, sustain, and improve our capability to prepare for, protect against, respond to, recover from, and mitigate all hazards.

Fire Adapted Community – A community fully prepared for its wildfire risk by taking actions to address safety, homes, neighborhoods, businesses and infrastructure, forest, parks, open spaces, and other community assets.

Firewise Program – A national initiative with a purpose to reduce structural losses from wildland fires.

Firewise Community/USA – A national recognition program for communities that take action to protect themselves from wildland fire. To qualify a community must have a wildfire risk assessment by the Georgia Forestry Commission, develop a mitigation action plan, have an annual firewise mitigation/education event, have dedicated firewise leadership, and complete the certification application.

Fuels – All combustible materials within the wildland/urban interface or intermix including, but not limited to, vegetation and structures.

Fuel Modification – Any manipulation or removal of fuels to reduce the likelihood of ignition or the resistance to fire control.

Hazard & Wildfire Risk Assessment – An evaluation to determine an area's (community's) potential to be impacted by an approaching wildland fire.

Healthy Forests Initiative - Launched in August 2002 by President Bush (following passage of the Healthy Forests Restoration Act by Congress) with the intent to reduce the risks severe wildfires pose to people, communities, and the environment.

Home Ignition Zone (Structure Ignition Zone) - *Treatment area for wildfire protection. The "zone" includes the structure(s) and their immediate surroundings from 0-200 ft.* Mitigation – An action that moderates the severity of a fire hazard or risk.

National Fire Plan – National initiative, passed by Congress in the year 2000, following a landmark wildland fire season, with the intent of actively responding to severe wildland fires and their impacts to communities while ensuring sufficient firefighting capacity for the future.

National Fire Protection Association (NFPA) - An international nonprofit organization established in 1896, whose mission is to reduce the worldwide burden of fire and other hazards on the quality of life by providing and advocating consensus codes and standards, research, training, and education.

National Wildfire Preparedness Day – Started in 2014 by the National Fire Protection Association as a day for communities to work together to prepare for the approaching wildfire season. It is held annually on the first Saturday in May.

Prescribed Burning (prescribed fire) – The use of planned fire that is deliberately set under specific fuel and weather condition to accomplish a variety of management objectives and is under control until it burns out or is extinguished.

Ready, Set, Go - A program fire services use to help homeowners understand wildfire preparedness, awareness, and planning procedures for evacuation.

Southern Group of State Foresters – Organization whose members are the agency heads of the forestry agencies of the 13 southern states, Puerto Rico and the Virgin Islands.

Stakeholders– Individuals, groups, organizations, businesses or others who have an interest in wildland fire protection and may wish to review and/or contribute to the CWPP content.

Wildfire or Wildland Fire – An unplanned and uncontrolled fire spreading through vegetative fuels.

Wildland/Urban Interface - The presence of structures in locations in which the authority having jurisdiction (AHJ) determines that topographical features, vegetation, fuel types, local weather conditions and prevailing winds result in the potential for ignition of the structures within the area from flames and firebrands from a wildland fire (NFPA 1144, 2008).

X. SOURCES OF INFORMATION

Publications/Brochures/Websites:

- FIREWISE materials can be ordered at <u>www.firewise.org</u>
- Georgia Forestry Commission <u>www.georgiafirewise.org</u>

• Examples of successful wildfire mitigation programs can be viewed at the website for National Database of State and Local wildfire Hazard Mitigation Programs sponsored by the U.S. Forest Service and the Southern Group of State Foresters www.wildfireprograms.com

• Information about a variety of interface issues (including wildfire) can be found at the USFS website for Interface South: <u>www.interfacesouth.org</u>

• Information on codes and standards for emergency services including wildfire can be found at <u>www.nfpa.org</u>

• Information on FEMA Assistance to Firefighters Grants (AFG) can be found at <u>www.firegrantsupport.com</u>

• Information on National Fire Plan grants can be found at http://www.federalgrantswire.com/national-fire-plan--rural-fire-assistance.html

• Southern Wildfire Risk Assessment website SouthWRAP <u>www.SouthernWildfireRisk.com</u>

- Fire Adapted Communities <u>www.fireadapted.org</u>
- Ready, Set, Go <u>www.wildlandfirersg.org</u>
- National Wildfire Preparedness Day <u>www.wildfireprepday.org</u>

Appended Documents:

Harris County Southern Wildfire Risk Assessment Summary Report (SWRA) Harris County Wildfire assessment scoresheets

All files that make up this plan are available in an electronic format from the Georgia Forestry Commission.



Georgia Forestry Commission 5645 Riggins Mill Rd Dry Branch, GA 31020

1-800-GA-TREES GaTrees.org

The Georgia Forestry Commission provides leadership, service, and education in the protection and conservation of Georgia's forest resources.

An Equal Opportunity Employer and Service Provider