

A Program of the Georgia Forestry Commission with support from the U.S. Forest Service

Community Wildfire Protection Plan An Action Plan for Wildfire Mitigation and Conservation of Natural Resources

Georgetown-Quitman County, Georgia



SIGNATURE PAGE

Honorable Carvel Lewis, Chairman	Date
Quitman County Board of City/County Commiss	sioners
John Everit Pate	Date
Quitman County Fire Chief	
Bradley Taylor	Date
Quitman County EMA Director	Dute
C	
Doug Padding	Date
Doug Redding GFC Ranger III	Date

Prepared by:

Doug Redding, Stewart/Quitman/Webster, Ranger III Eric Mosley, Community Wildfire Protection Specialist (Initial Plan 2011) Beryl Budd, Wildfire Prevention Specialist (revised plan 2018) Georgia Forestry Commission Stewart/Quitman/Webster County Unit 1766 Valley Rd. Lumpkin GA 31815

The following report is a collaborative effort among various entities; the representatives listed below comprise the core decision-making team responsible for this report and mutually agree on the plan's contents:

County Commission Chair, Quitman County

Quitman County Emergency Management Director/Fire Chief

Doug Redding Ranger, Stewart/Quitman/Webster County Forestry Unit

Eric Mosley Community Wildfire Protection Specialist

Beryl Budd Wildfire Prevention Specialist

PLAN CONTENTS

I.	Objectives	1
	Community Collaboration	
	Community Background and Wildfire History	
	Community Base Maps	
V.	Community Wildfire Risk Assessment	11
VI.	Southern Wildfire Risk Assessment & Risk Hazards Maps	16
VII.	Prioritized Mitigation Recommendations	20
VIII.	Action Plan	24
IX.	Mitigation Assistance & Grant Funding.	27
X.	Glossary.	28
XI.	Sources of Information.	30
Ann	ended Documents:	

Quitman County Southern Wildfire Risk Assessment Summary Report (SWRA)

Stewart/Quitman/Webster County Wildfire Pre-suppression Plan

NFPA 1141 Standard for Fire Protection Infrastructure for Land Development in Suburban and Rural Areas.

Hazard and Wildfire Risk Assessment Score Sheet

I. OBJECTIVES

A Community Wildfire Protection Plan (CWPP) provides a community with a road map to reduce its risk from wildfire. A CWPP is designed through collaboration between state and local fire agencies, homeowners and landowners, and other interested parties such as city councils, utilities, homeowners associations, environmental organizations, and other local stakeholders. The plan identifies strategic sites and methods for risk reduction and structural protection projects across jurisdictional boundaries.

Comprehensive plans provide long-term guidance for growth, reflecting a community's values and future expectations. The plan implements the community's values and serves to protect natural and community resources and public safety. Planning also enables communities to address their development patterns in the Wildland Urban Interface and determine how they can reduce their risk through alternative development patterns. The formal legal standing of the plan and its central role in local government decision making underscores the opportunity to use this planning process as an effective means for reducing wildfire risk.

The mission of the following plan is to set clear priorities for the implementation of wildfire mitigation in Quitman County. The plan includes prioritized recommendations for the appropriate types and methods of fuel reduction and structure ignitability reduction that will protect this community and its essential infrastructure. It also includes a plan for wildfire suppression. Specifically, the plan includes community-centered actions that will:

- Educate citizens on wildfire, its risks, and ways to protect lives and properties,
- Support fire rescue and suppression entities,
- Focus on collaborative decision-making and citizen participation,
- Develop and implement effective mitigation strategies, and
- Develop and implement effective community ordinances and codes.

II. COMMUNITY COLLABORATION

Wildfire risk reduction strategies are most effective when approached collaboratively – involving groups of residents, elected officials, community decision makers, emergency managers, and natural resource mangers –and when combined with effective outreach approaches. Collaborative approaches make sense as the initial focus of any community attempting to work toward wildfire risk reduction. In all Community Wildfire Protection Plan collaborations, the goal is to cooperatively identify problems and reach a consensus for mutual action. In the case of wildfire mitigation, a reduction in the wildfire risk to the community's lives, houses, and property is the desired outcome.

The collaborative core team convened in early April 2011 to assess risks and develop the Community Wildfire Protection Plan. This CWPP was updated in 2018. The group is comprised of representatives from local county government, local fire authorities, and the Georgia Forestry Commission.

Below are the groups included in the task force:

Quitman County Government

County Fire Department

Emergency Management

Board of County Commissioners

Georgia Forestry Commission

It was decided to conduct community assessments on the basis of the high risk communities and the individual fire districts in the county. The representatives of the local Georgia Forestry Commission office reconvened in late August for the purpose of completing the following:

Risk Assessment Assessed wildfire hazard risks and prioritized mitigation actions.

The wildfire risk assessment will help homeowners, builders, developers, and emergency personnel whether the area needs attention and will help direct wildfire risk reduction practices to the

areas at highest risk.

Fuels Reduction Identified strategies for coordinating fuels treatment projects.

Structure Ignitability Identified strategies for reducing the ignitability of structures

within the Wildland interface.

Emergency Management Forged relationships among local government and fire districts and

developed/refined a pre-suppression plan.

Education and Outreach Developed strategies for increasing citizen awareness and action

and to conduct homeowner and community leader workshops. Outreach and education programs are designed to raise awareness and improve audience knowledge of wildfire risk reduction needs and practices. In the best cases, education and outreach programs will influence attitudes and opinions and result in effective action.

III. COUNTY BACKGROUND AND WILDFIRE HISTORY

County Background



Quitman County, in southwest Georgia, was established by an act of the state legislature in 1858. It became Georgia's 128th county and was named for General John A. Quitman within five months of his death. Quitman never lived in Georgia, but as the governor of Mississippi in the mid-1800s, he spoke persuasively in defense of states' rights and was instrumental in shaping Georgia's decision to secede from the Union. The legislature acknowledged his popularity and named the new county in his honor.

Separated from Alabama by the Chattahoochee River, Quitman is bordered on the north by Stewart County, on the east by Randolph County, on the south by Clay County, and on the west by Barbour County, Alabama. It consists of 152 square miles, predominantly rural farms and timberland.

The county seat, Georgetown, is also the county's only incorporated town. The town was originally named Tabanana after a local creek. Early settlers in the area included the Creek Indians, who regarded the Chattahoochee River, with its abundant clean and clear waters rife with fish life and snakes, in a spiritual context. The Creeks were known to bathe in the cool waters four times daily, a practice that was apparently therapeutic. Today a visible alligator population resides in the backwaters of the river.

European explorers first entered the region in the seventeenth century. Towns began to emerge along the river, and the Creek population gradually disappeared from the area. The introduction of the steamboat in the mid-nineteenth century encouraged rapid growth along the Chattahoochee,

including Quitman County, and the river became the major waterway for the cotton trade.



By the Civil War (1861-65), the river's centrality to southern commerce caused a considerable contest to be waged over its control. The Confederacy's efforts to protect the Chattahoochee from Union forces were among its first strategies of engagement.

Chattahoochee River

By 1900 the county population was 4,701 persons, despite Georgetown's unsavory reputation as a center for gambling and

prostitution. The Cotton Exchange functioned as the sole mercantile facility for both the county and city, but around 1920 its owner absconded with an entire cotton crop and all of the cash on hand. He was later apprehended and prosecuted, but his crimes caused Georgetown to be without banking services for nearly eighty years. By 1970 the county population had dwindled to 2,180 persons, but by 2000 it had grown slowly to 2,598 (52.1 percent white, 46.9 percent black, and 0.5 percent Hispanic).

Quitman County remains predominantly rural. The 2002 U.S. Census of Agriculture listed 23 farms in the county with 14,330 acres under cultivation. Harvests of the principal crops, corn (for grain) and peanuts, dropped between 1997 and 2002: corn to 1,700 bushels in 2002 from 41,650 in 1997; peanuts to a negligible amount (withheld by the census to avoid disclosing data for individual farms) in 2002 from 2.2 million bushels in 1997.



Lake Walter F. George

Wildfire History

Recent data show that a majority of the fastest growing areas in the U.S. are in wildfire-prone environments. It is not a surprise that some of these fastest growing areas are in Georgia. In last decade of the 20th Century, Georgia's population increased substantially. Homeowners in Georgia must contend with natural hazards including wildfire, tornados, and flooding. This combination of factors – burgeoning population, abundant natural areas, development pressures, and lack of public awareness makes Georgia a perfect state for creating solutions to various hazards. Georgia is looked to throughout the southern region as a leader in comprehensive and hazard mitigation planning.

Many of Georgia's existing and new residents living in the urban interface are unaware of the vital role fire plays in our landscape and that their homes are extremely vulnerable to wildfire damage. Balancing development pressures with wildfire risk reduction and education creates a unique challenge for local governments, emergency managers, and wildfire management agencies such as the Georgia Forestry Commission.

Over the past ten years, Quitman County has averaged 8.1 reported wildfires per year. The occurrence of these fires is fairly uniform throughout the year with a slight peak in the months of February and March and a slight decrease during the fall and summer months. These fires have burned an average of 41 acres annually. While the numbers of fires remain fairly similar every month, there is a marked difference in the monthly acreage lost. The monthly acres lost during the late winter through summer period show a tenfold increase over the acres lost during the fall and early winter. Additionally while the annual numbers of fires have not increased noticeably during the 10 year period that records are available, the annual acreage lost appears to have decreased in later years. This perhaps a result of the increase in the practice of prescribed burning. The local Georgia Forestry Commission office needs to be commended for their valiant work increasing their very impressive prescribed burning regiment. Despite their work, more homes are being built outside of traditional communities into the wildland urban interface. With this migration of people to the wildland urban interface the potential for a wildfire disaster continues to increase for Quitman County.

The leading causes of these fires in Quitman County were escaped debris fires and incendiary which came to almost 50 percent of all fires reported. Though these causes are a bit disturbing, local efforts of outreach and education can easily curb this problem.

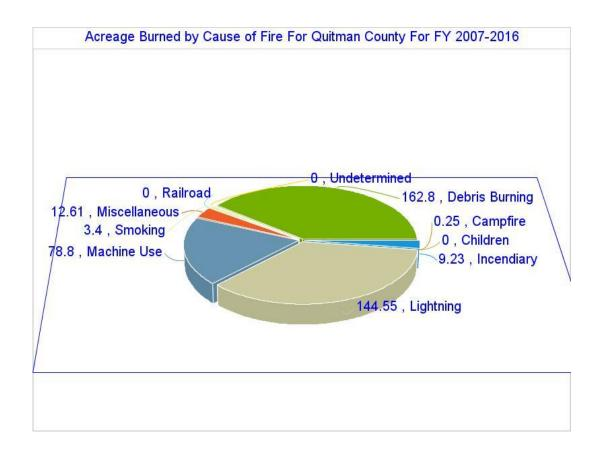
Cause	Fires	Acres	Fires 5 Yr Avg	Acres 5 Yr Avg
Debris: Ag Fields, Pastures, Orchards, Etc	0	0.00	0.80	1.77
Debris: Escaped Prescribed Burn	0	0.00	0.60	1.76
Debris: Residential, Leafpiles, Yard, Etc	0	0.00	1.40	21.17
Debris: Site Prep - Forestry Related	4	9.59	3.00	10.08
Incendiary	0	0.00	0.20	0.06
<u>Lightning</u>	0	0.00	0.20	5.70
Machine Use	0	0.00	0.40	0.23
Miscellaneous: Other	0	0.00	0.20	0.20
Miscellaneous: Spontaneous Heating/Combustion	0	0.00	0.20	0.09
Totals for County: Quitman Year: 2017	4	9.59	7.00	41.06

The table above indicates wildfire activity in Quitman County during the last fiscal year (2017), which ended June 30, 2017. The table below indicates the acreage burned and number of wildfires in Quitman County for fiscal years 2007-2016. The yearly average size is contrasted to the statewide average size.

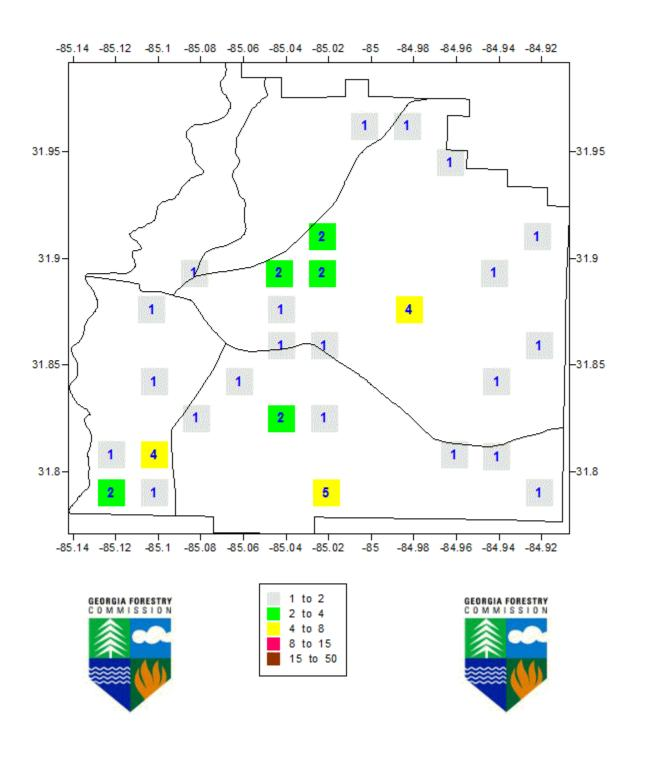
Acreage Burned /Number of Fires For Quitman County For FY 2007-2016					
Year	Acreage Burned	Number of Fires	Average Size	Statewide Average Size	
2007	24.01	9	2.67	18.64	
2008	36.25	7	5.18	4.56	
2009	28.69	4	7.17	3.90	
2010	12.09	6	2.02	3.93	
2011	137.42	12	11.45	17.56	
2012	41.20	15	2.75	5.08	
2013	44.96	11	4.09	4.53	
2014	40.90	4	10.23	5.02	
2015	38.36	13	2.95	4.42	
2016	7.76	2	3.88	6.29	

Number of Fires by Cause for Quitman County for FY 2007 to 2016

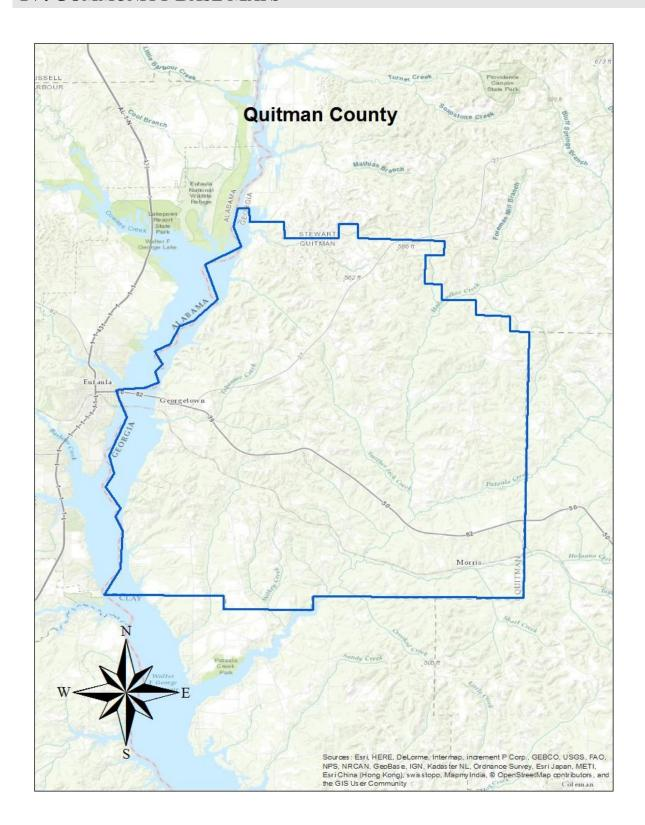
Year	Campfire	Children	Debris Burning	Incendiary	Lightning	Machine Use	Miscellaneous	Railroad	Smoking
2007	0	0	6	0	1	1	1	0	0
2008	0	0	4	0	0	3	0	0	0
2009	0	0	3	0	0	0	1	0	0
2010	0	0	3	2	0	1	0	0	0
2011	0	0	3	0	3	4	1	0	1
2012	1	0	8	0	1	5	0	0	0
2013	0	0	5	0	0	2	4	0	0
2014	0	0	3	0	1	0	0	0	0
2015	0	0	13	0	0	0	0	0	0
2016	0	0	2	0	0	0	0	0	0

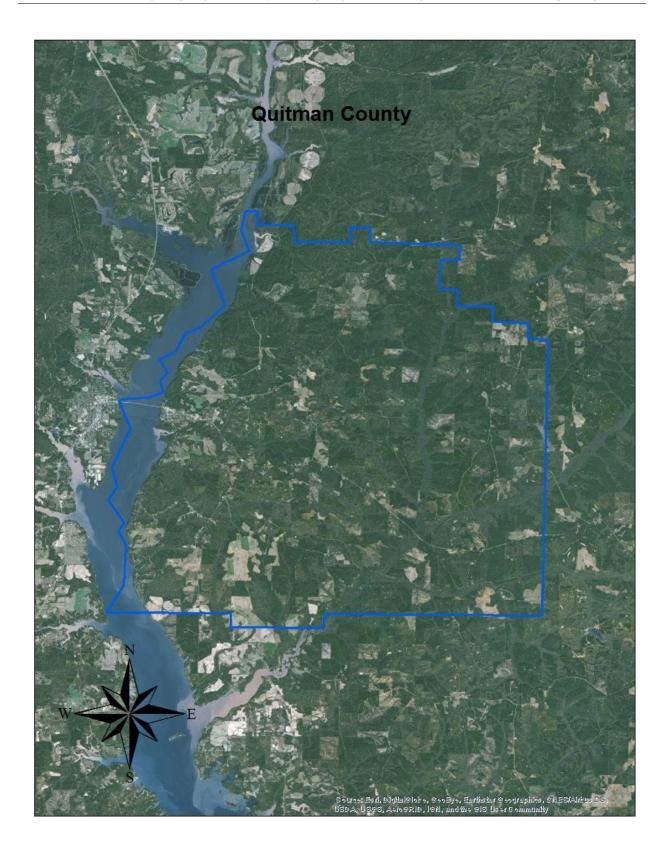


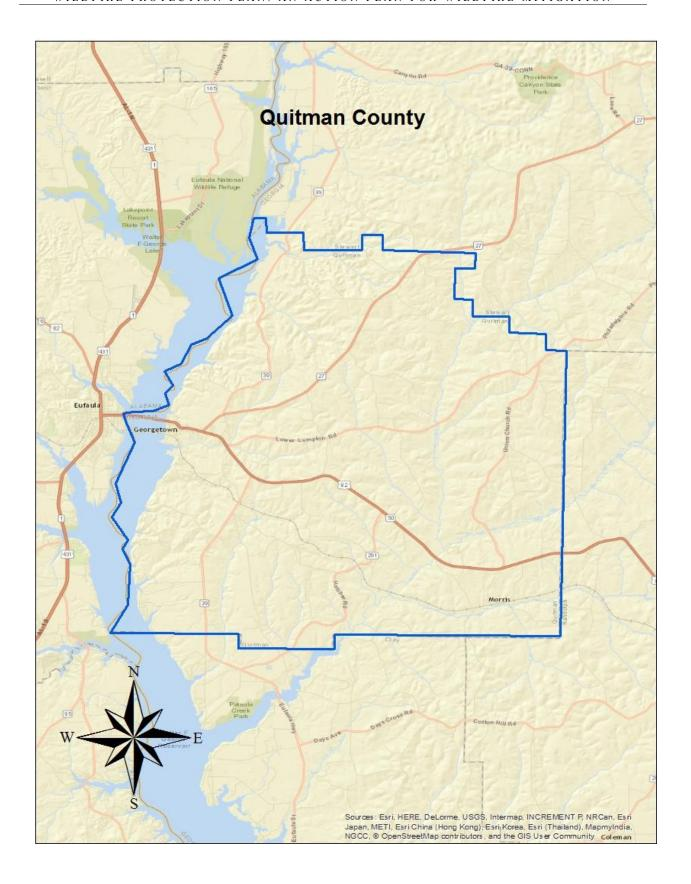
Fire Occurrence Map for Quitman County for Fiscal Year 2012-2016



IV. COMMUNITY BASE MAPS







V. COMMUNITY WILDFIRE RISK ASSESSMENT

The Wildland-Urban Interface

There are many definitions of the Wildland-Urban Interface (WUI), however from a fire management perspective it is commonly defined as an area where structures and other human development meet or intermingles with undeveloped wildland or vegetative fuels. As fire is dependent on a certain set of conditions, the National Wildfire Coordinating Group has defined the wildland-urban interface as a set of conditions that exists in or near areas of wildland fuels, regardless of ownership. This set of conditions includes type of vegetation, building construction, accessibility, lot size, topography and other factors such as weather and humidity. When these conditions are present in certain combinations, they make some communities more vulnerable to wildfire damage than others. This "set of conditions" method is perhaps the best way to define wildland-urban interface areas when planning for wildfire prevention, mitigation, and protection activities.

There are three major categories of wildland-urban interface. Depending on the set of conditions present, any of these areas may be at risk from wildfire. A wildfire risk assessment can determine the level of risk.

- 1. "Boundary" wildland-urban interface is characterized by areas of development where homes, especially new subdivisions, press against public and private wildlands, such as private or commercial forest land or public forests or parks. This is the classic type of wildland-urban interface, with a clearly defined boundary between the suburban fringe and the rural countryside.
- 2. "Intermix" wildland-urban interface areas are places where improved property and/or structures are scattered and interspersed in wildland areas. These may be isolated rural homes or an area that is just beginning to go through the transition from rural to urban land use.
- **3. "Island" wildland-urban interface**, also called occluded interface, are areas of wildland within predominately urban or suburban areas. As cities or subdivisions grow, islands of undeveloped land may remain, creating remnant forests. Sometimes these remnants exist as parks, or as land that cannot be developed due to site limitations, such as wetlands.



WUI is described as the area where structures and other human improvements meet and intermingle with undeveloped wildland or vegetative fuels.

Wildland Urban Interface Hazards

Firefighters in the wildland urban interface may encounter hazards other than the fire itself, such as hazardous materials, utility lines and poor access.

Hazardous Materials

• Common chemicals used around the home may be a direct hazard to firefighters from flammability, explosion potential and/or vapors or off-gassing. Such chemicals include paint, varnish and other flammable liquids; fertilizer; pesticides; cleansers; aerosol cans, fireworks, batteries and ammunition. In addition, some common household products such as plastics may give off very toxic fumes when they burn. Stay OUT of the smoke from burning structures and any unknown sources such as trash piles.

Illicit Activities

 Marijuana plantations or drug production labs may be found in wildland urban interface areas. Extremely hazardous materials such as propane tanks and flammable/toxic chemicals may be encountered, as well as booby traps.

Propane tanks

Both large (household size) and small (gas grill size) liquefied propane gas (LPG) tanks
can present hazards to firefighters, including explosion. See the "LPG Tank Hazards"
discussion for details.

Utility lines

• Utility lines may be located above and below ground and may be cut or damaged by tools or equipment. Don't spray water on utility lines or boxes.

Septic tanks and fields

• Below-ground structures may not be readily apparent and may not support the weight of engines or other apparatus.

New construction materials

• Many new construction materials have comparatively low melting points and may "off-gas" extremely hazardous vapors. Plastic decking materials that resemble wood are becoming more common and may begin softening and losing structural strength at 180° F, though they normally do not sustain combustion once direct flame is removed. However, if they continue to burn they exhibit the characteristics of flammable liquids.

Pets and livestock

 Pets and livestock may be left when residents evacuate and will likely be highly stressed, making them more inclined to bite and kick. Firefighters should not put themselves at risk to rescue pets or livestock.

Evacuation occurring

Firefighters may be taking structural protection actions while evacuations of residents are
occurring. Be very cautious of people driving erratically. Distraught residents may refuse
to leave their property, and firefighters may need to disengage from fighting fire to contact
law enforcement officers for assistance. In most jurisdictions firefighters do not have the
authority to force evacuations. Firefighters should not put themselves at risk trying to
protect someone who will not evacuate!

Limited access

• Narrow one-lane roads with no turn-around room, inadequate or poorly maintained bridges and culverts are frequently found in wildland urban interface areas. Access should be sized-up and an evacuation plan for all emergency personnel should be developed.

The wildland fire risk assessments conducted in 2011 by the Georgia Forestry Commission returned an average score of 117, placing Quitman County in the "very high risk" hazard range. The risk assessment instrument used to evaluate wildfire hazards to Quitman County's WUI was the Hazard and Wildfire Risk Assessment Checklist. The instrument takes into consideration accessibility, vegetation (based on fuel models), roofing assembly, building construction, and availability of fire protection resources, placement of gas and electric utilities, and additional rating factors. A copy of the assessment score sheet will be part of the appendix. The following factors contributed to the wildfire hazard score for Quitman County:

- Dead end roads with inadequate turn-arounds
- Narrow roads without drivable shoulders
- Long, narrow, and poorly labeled driveways
- Limited street signs and homes not clearly addressed
- Thick, highly flammable vegetation surrounding many homes
- Minimal defensible space around structures
- Homes with wooden siding and roofs with heavy accumulations of vegetative debris
- No pressurized or non-pressurized water systems available
- Above ground utilities
- Large, adjacent areas of forest or wildlands
- Heavy fuel buildups in adjacent wildlands
- Undeveloped lots comprising half the total lots in many rural communities.
- High occurrence of wildfires in the several locations
- Distance from fire stations
- Lack of homeowner or community organizations

The Communities-at-Risk within Quitman County that led to its Very High risk rating are:

Community	Score	Hazard Rating
Vine Branch	88	High Hazard
Morris	121	Extreme Hazard
Cross Roads	130	Extreme Hazard
Chattahochee Estates	122	Extreme Hazard
Deer Point	120	Very High Hazard
Winding Way	120	Very High Hazard
Watson's Landing	123	Extreme Hazard
Bonaparts Retreat	114	Very High Hazard
Mossy Oak	103	Very High Hazard
County Line	88	High Hazard
Club 39	116	Very High Hazard

These hazard ratings were completed by the Georgia Forestry Commission's local office during the month of June 2011. The Georgia Forestry Commission Hazard and Wildfire Risk Assessment Score Sheets were used. This document evaluates communities (groups of homes) based upon six criteria: community access, surrounding vegetation, building construction, fire protection, utilities and additional rating factors. The cumulative wildfire hazard rating scores range from a low rating of 0 to 50 points to an extreme hazard rating with over 120 points. The cumulative wildfire hazard rating scores help establish priorities for mitigation activities in the CWPP Action Plan.

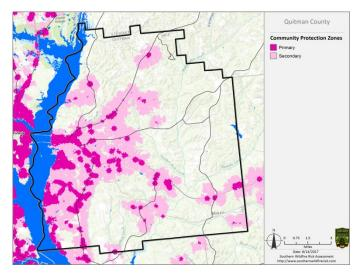


Prescribed burning of woodlands is the best management practice to reduce hazardous fuel accumulation. The Georgia Forestry Commission can provide a prescribed burning plan, establish fire breaks, and can also provide equipment standby and assist with burning when personnel are available.

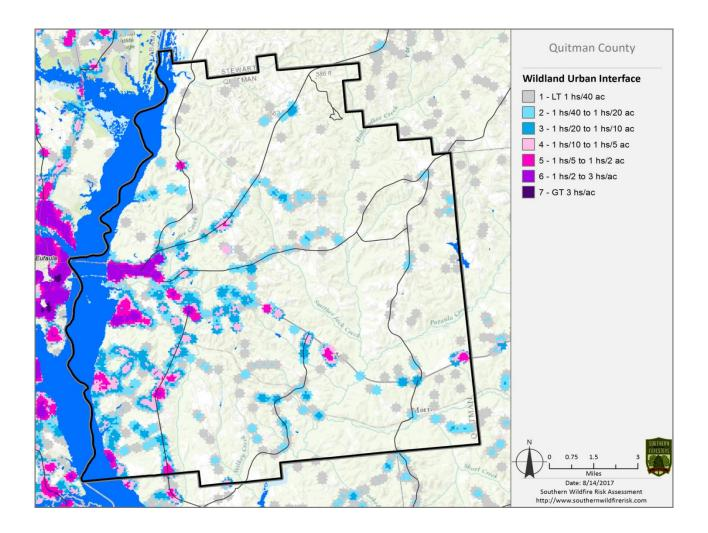
VI. SOUTHERN WILDFIRE RISK ASSESSMENT & RISK HAZARD MAPS

The Southern Wildfire Risk Assessment tool, developed by the Southern Group of State Foresters, was released to the public in July 2014. This tool allows users of the Professional Viewer application of the Southern Wildfire Risk Assessment (SWRA) web Portal (SouthWRAP) to define a specific project area and summarize wildfire related information for this area. A detailed risk summary report is generated using a set of predefined map products developed by the Southern Wildfire Risk Assessment project which have been summarized explicitly for the user defined project area. A risk assessment summary was generated for Quitman County. The SouthWRAP (SWRA) products included in this report are designed to provide the information needed to support the following key priorities:

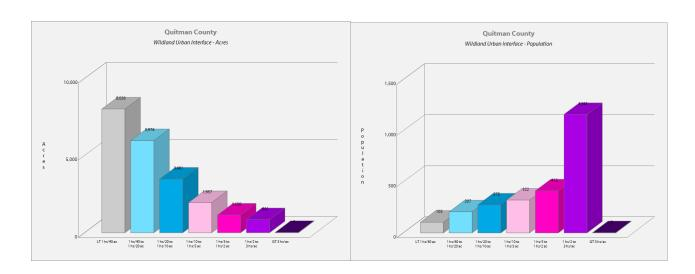
- Identify areas that are most prone to wildfire
- Identify areas that may require additional tactical planning, specifically related to mitigation projects and Community Wildfire Protection Planning
- Provide the information necessary to justify resource, budget and funding requests
- Allow agencies to work together to better define priorities and improve emergency response, particularly across jurisdictional boundaries
- Define wildland communities and identify the risk to those communities
- Increase communication and outreach with local residents and the public to create awareness and address community priorities and needs
- Plan for response and suppression resource needs
- Plan and prioritize hazardous fuel treatment programs

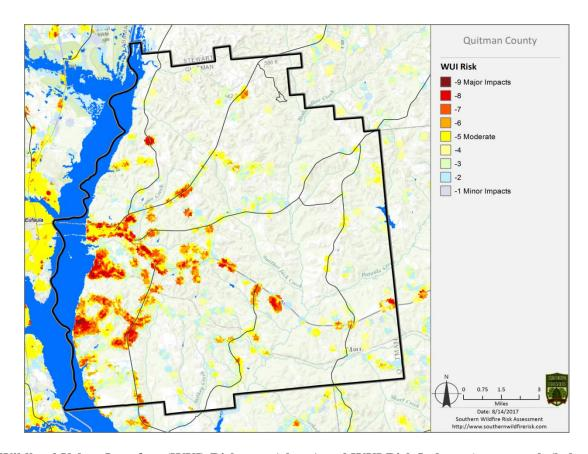


Community Protection Zones map from the Quitman County SWRA

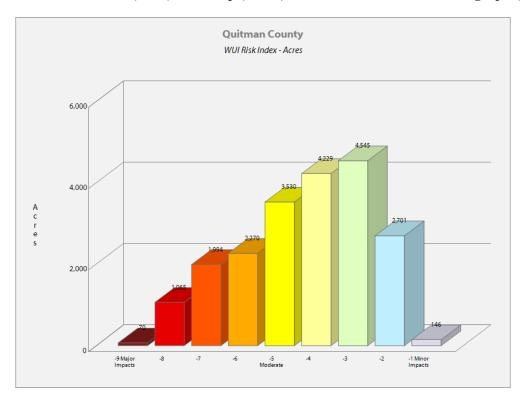


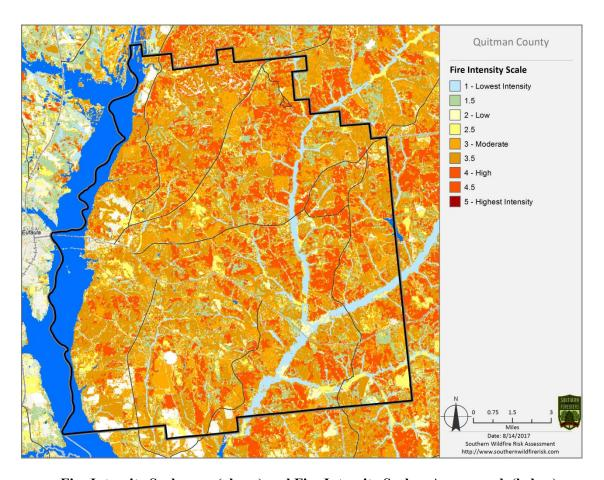
Wildland Urban Interface (WUI) map (above) and WUI Acres and Population Graphs (below)



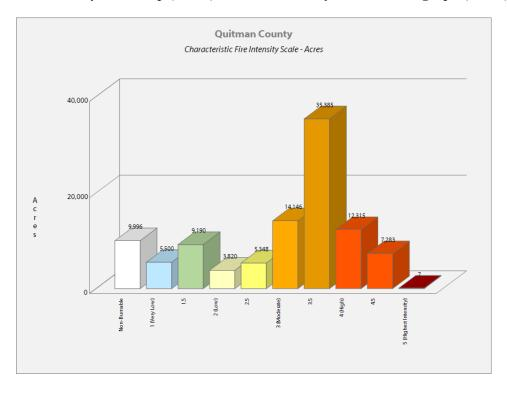


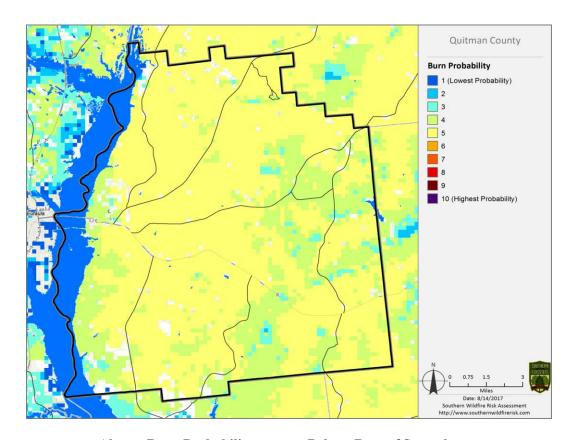
Wildland Urban Interface (WUI) Risk map (above) and WUI Risk Index – Acres graph (below)



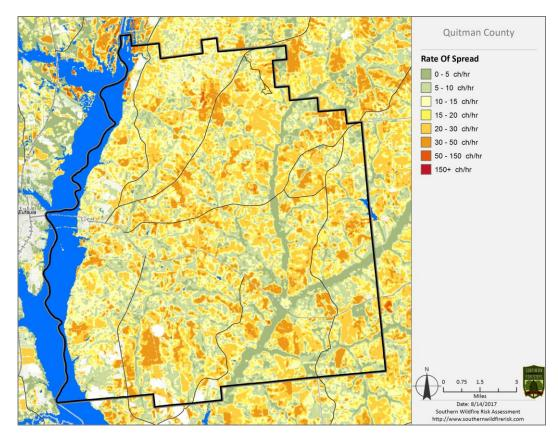


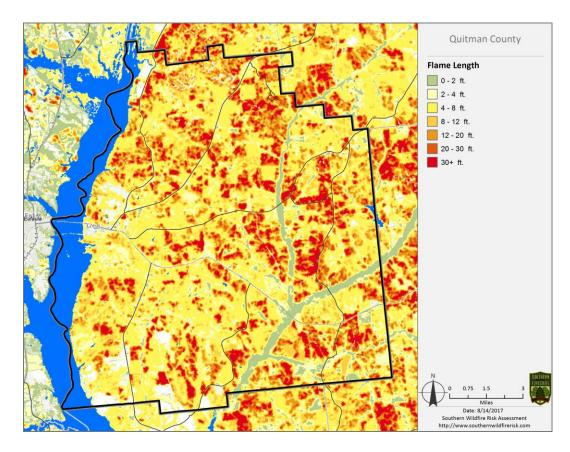
Fire Intensity Scale map (above) and Fire Intensity Scale – Acres graph (below)



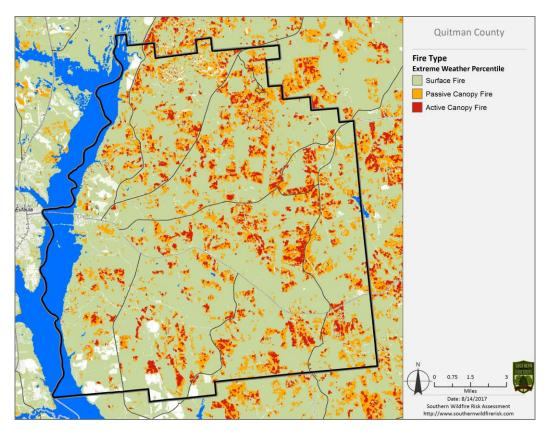


Above: Burn Probability map Below: Rate of Spread map





Above: Flame Height map Below: Fire Type map



VII. PRIORITIZED MITIGATION RECOMMENDATIONS

Executive Summary

As West Georgia continues to see increased growth from other areas seeking less crowded and warmer climes, new development will occur more frequently on forest and wildland areas. Quitman County will have an opportunity to significantly influence the wildland fire safety of new developments. It is important that new development be planned and constructed to provide for public safety in the event of a wildland fire emergency.

Over the past 20 years, much has been learned about how and why homes burn during wildland fire emergencies. Perhaps most importantly, case histories and research have shown that even in the most severe circumstances, wildland fire disasters can be avoided. Homes can be designed, built and maintained to withstand a wildfire even in the absence of fire services on the scene. The national Firewise Communities program is a national awareness initiative to help people understand that they don't have to be victims in a wildfire emergency. The National Fire Protection Association has produced two standards for reference: NFPA 1144 Standard for Reducing Structure Ignition Hazards from Wildland Fire. 2008 Edition and NFPA 1141 Standard for Fire Protection Infrastructure for Land Development in Suburban and Rural Areas.

In 2012 the International Code Council developed the International Wildland Urban Interface Code (IWUIC). This code was adopted by the Georgia Legislature in 2014 for Counties to use when developing building and zoning codes in the Wildland Urban Interface (WUI) to help reduce risk and minimize structure loss.

When new developments are built in the Wildland/Urban Interface, a number of public safety challenges may be created for the local fire services: (1) the water supply in the immediate areas may be inadequate for fire suppression; (2) if the Development is in an outlying area, there may be a longer response time for emergency services; (3) in a wildfire emergency, the access road(s) may need to simultaneously support evacuation of residents and the arrival of emergency vehicles; and (4) when wildland fire disasters strike, many structures may be involved simultaneously, quickly exceeding the capability of even the best equipped fire departments.

The following recommendations were developed by the Quitman County CWPP Core team as a result of surveying and assessing fuels and structures and by conducting meetings and interviews with county and city officials. A priority order was determined based on which mitigation projects would best reduce the hazard of wildfire in the assessment area.

Proposed Community Hazard and Structural Ignitability Reduction Priorities

Primary Protection for Community and Its Essential Infrastructure					
Treatment Area	Treatment Types	Treatment Method(s)			
1. All Structures	Create minimum of 30-feet of defensible space**	Trim shrubs and vines to 30 feet from structures, trim overhanging limbs, replace flammable plants near homes with less flammable varieties, remove vegetation around chimneys.			
2. Applicable Structures	Reduce structural ignitability**	Clean flammable vegetative material from roofs and gutters, store firewood appropriately, install skirting around raised structures, store water hoses for ready access, and replace pine straw and mulch around plantings with less flammable landscaping materials.			
3. Community Clean-up Day National Wildfire Preparedness Day	Cutting, mowing, pruning**	Cut, prune, and mow vegetation in shared community spaces.			
4. Driveway Access	Culvert installation	See that adequate lengths of culverts are installed to allow emergency vehicle access.			
5. Road Access	Identify needed road improvements	As roads are upgraded, widen to minimum standards with at least 50 foot diameter cul-de-sacs or turn-arounds.			
Proposed Community Wildla	nd Fuel Reduction Prior	ities			
Treatment Area	Treatment Types	Treatment Method(s)			
Adjacent WUI Lands	Reduce hazardous fuels	Encourage prescribed burning and understory mowing for private landowners and industrial timberlands particularly adjacent to residential areas.			
1. Adjacent Wor Lands	Reduce nazardous rucis	Seek FEMA Pre-Disaster Mitigation Grants for WUI fuel reduction work around at-risk communities and infrastructure.			
2. Railroad Corridors	Reduce hazardous fuels	Encourage railroads to better maintain their ROW eliminating brush and grass through herbicide and mowing. Maintain firebreaks along ROW adjacent to residential areas.			

3. Existing Fire Lines	Reduce hazardous fuels	Work with the local Georgia Forestry Commission office to clean and re- harrow existing fire lines.			
Proposed Improved Comm	unity Wildland Fire Resp	onse Priorities			
1. Water Sources	Dry Hydrants	Inspect, maintain and improve access to existing dry hydrants. Add signage along roads to mark hydrants. There is a county wide water system with hydrants available at every intersection.			
2. Fire Stations	Equipment	Wildland hand tools. Lightweight Wildland PPE Gear and handtools were acquired under the GFC 50/50 grant. This equipment included chainsaws, hard hats, safety goggles, glove, and ppe. Investigate need for "brush" trucks near communities at risk. The Fire Department has acquired, through the FFP program, two Air Force M1087 trucks with 1200 gallon tanks.			
3. Water Sources	Drafting equipment	Investigate need for additional drafting pumps.			
4. Personnel	Training	Obtain Wildland Fire Suppression training for fire personnel to include S130, S190, and S215. Ready Set Go training			
**Actions to be taken by homeowners and community stakeholders					

Proposed Education and Outreach Priorities

1. Conduct "How to Have a Firewise Home" Workshops for Communities-at-Risk

Set up and conduct a workshop for homeowners that teach the principles of making homes and properties safe from wildfire. Topics for discussion include defensible space, landscaping, building construction, etc. Workshop will be scheduled for evenings or weekends when most homeowners are available and advertised through local media outlets.

Distribute materials promoting Firewise practices and planning through local community and governmental meetings.

2. Conduct "Firewise" Workshop for Community Leaders

Arrange for GFC Firewise Coordinator to work with local community leaders and governmental officials on the importance of "Firewise Planning" in developing ordinances and codes as the county as the need

arises. Identified "communities-at-risk" including: Cross Roads, Deer Point, and Chattahoochee Estates should be sought after for inclusion in the National Firewise Communities Program.

3. Spring Clean-up Event

Conduct clean-up event every spring involving the Georgia Forestry Commission, Quitman County Fire Departments, City of Georgetown and local residence of rural Quitman County. Set up information table with educational materials and refreshments. Initiate the event with a morning briefing by GFC Firewise coordinator and local fire officials detailing plans for the day and safety precautions. The National Wildfire Preparedness Day, sponsored by the National Fire Protection Association (NFPA), is held annually on the first Saturday in May. This would be an excellent time to hold an event. Activities may include the following:

- Clean flammable vegetative material from roofs and gutters
- Trim shrubs and vines to 30 feet away from structures
- Trim overhanging limbs
- Clean hazardous or flammable debris from adjacent properties

4 Informational Packets

Develop and distribute informational packets to be distributed by realtors and insurance agents. Included in the packets are the following:

- Be Firewise Around Your Home
- Firewise Guide to Landscape and Construction
- Firewise Communities USA brochures
- Fire Adapted Community materials
- Ready Set Go materials

5. Wildfire Protection Display

Create and exhibit a display for the general public at the local events. Display can be independent or combined with the Georgia Forestry Commission display.

6. Media

Invite the local and regional news media to community "Firewise" functions for news coverage and regularly submit press releases documenting wildfire risk improvements in Quitman County.

Utilize radio, TV, and social media to reach new audiences.

VIII. ACTION PLAN

Roles and Responsibilities

The following roles and responsibilities have been developed to implement the action plan:

Role	Responsibility				
Hazardous Fuels and Structural Ignitability Reduction					
Quitman County WUI Fire Council	Create this informal team or council comprised of residents, GFC officials, County Fire department officials, a representative from the city and county government and the EMA Director for Quitma County. Meet periodically to review progress towards mitigation goals, appoint and delegate special activities, work with federal, state, and local officials to assess progress and develop future goal and action plans. Work with residents to implement projects and Firewise activities.				
Key Messages to focus on	1 Defensible Space and Firewise Landscaping				
, ,	2 Debris Burning Safety				
	3 Firewise information for homeowners				
	4 Prescribed burning benefits				
Communications objectives	 Create public awareness for fire danger and defensible space issues Identify most significant human cause fire issues Enlist public support to help prevent these causes Encourage people to employ fire prevention and defensible spaces in their communities. 				
Target Audiences	1 Homeowners2 Forest Landowners and users3 Civic Groups4 School Groups				
Methods	 News Releases, TV, Radio Personal Contacts and Social Media Key messages and prevention tips Visuals such as signs, brochures and posters 				

Spring Clean-up Day (National Wildfire Preparedness Day)				
Event Coordinator	Event Coordinator Coordinate day's events and schedule, catering for cookout, guest attendance, and moderate activities the day of the day of the event			
Event Treasurer	Collect funds from residents to cover food, equipment rentals, and supplies.			
Publicity Coordinator	Advertise event through neighborhood newsletter, letters to officials, and public service announcements (PSAs) for local media outlets. Publicize post-event through local paper and radio PSAs.			
Work Supervisor	Develop volunteer labor force of community residents; develop labor/advisory force from Georgia Forestry Commission, Quitman County Fire Departments, and Emergency Management Agency. Procure needed equipment and supplies. In cooperation with local city and county officials, develop safety protocol. Supervise work and monitor activities for safety the day of the event.			

Funding Needs

The following funding is needed to implement the action plan:

Project		Estimated Cost	Potential Funding Source(s)
	Create a minimum of 30 feet of defensible pace around structures	Varies	Residents will supply labor and fund required work on their own properties.
fla ap sk w ne	Reduce structural ignitability by cleaning lammable vegetation from roofs and gutters; ppropriately storing firewood, installing kirting around raised structures, storing vater hoses for ready access, replacing pine eedles and mulch around plantings with less lammable material.	Varies	Residents will supply labor and fund required work on their own properties.
be ho m re sk	amend codes and ordinances to provide etter driveway access, increased visibility of ouse numbers, properly stored firewood, ninimum defensible space brush clearance, equired Class A roofing materials and kirting around raised structures, planned naintenance of community lots.	No Cost	To be adopted by city and county government.
	pring Cleanup Day (National Wildfire Preparedness Day, 1st Saturday in May)	Varies	Community Business Donations.
5. Fu	uel Reduction Activities	\$15 / acre	FEMA & USFS Grants

Assessment Strategy

To accurately assess progress and effectiveness for the action plan, the Quitman County WUI Fire Council will implement the following:

- Annual wildfire risk assessment will be conducted to re-assess wildfire hazards and prioritize needed actions.
- Mitigation efforts that are recurring (such as mowing, burning, and clearing of defensible space) will be incorporated into an annual renewal of the original action plan.
- Mitigation efforts that could not be funded in the requested year will be incorporated into the annual renewal of the original action plan.
- Continuing educational and outreach programs will be conducted and assessed for effectiveness. Workshops will be evaluated based on attendance and post surveys that are distributed by mail 1month and 6 months following workshop date.
- The Quitman County WUI Council will publish an annual report detailing mitigation projects initiated and completed, progress for ongoing actions, funds received, funds spent, and in-kind services utilized. The report will include a "state of the community" section that critically evaluates mitigation progress and identifies areas for improvement. Recommendations will be incorporated into the annual renewal of the action plan.
- An annual survey will be distributed to residents soliciting information on individual mitigation efforts on their own property (e.g., defensible space). Responses will be tallied and reviewed at the next Quitman County WUI Council meeting. Needed actions will be discussed and delegated.

This plan should become a working document that is shared by local, state, and federal agencies that will use it to accomplish common goals. An agreed-upon schedule for meeting to review accomplishments, solve problems, and plan for the future should extend beyond the scope of this plan. Without this follow up this plan will have limited value

IX. MITIGATION ASSISTANCE & GRANT FUNDING

Community Protection Grant: US Forest Service sponsored prescribed fire program. Communities with "at-risk" properties that lie within ten miles of a National Forest, National Park Service or Bureau of Land Management tracts may apply with the Georgia Forestry Commission to have their land prescribe burned free-of-charge. Forest mastication, where it is practical with Georgia Forestry Commission equipment, is also available under this grant program.

FEMA Mitigation Policy MRR-2-08-01: through GEMA – Hazard Mitigation Grant Program (HMGP) and Pre-Disaster Mitigation Program (PDM).

- 1. To provide technical and financial assistance to local governments to assist in the implementation of long term, cost effective hazard mitigation accomplishments.
- 2. This policy addresses wildfire mitigation for the purpose of reducing the threat to all-risk structures through creating defensible space, structural protection through the application of ignition resistant construction and limited hazardous fuel reduction to protect life and property.
- With a completed registered plan (addendum to the State Plan) counties can apply for pre-mitigation funding. They will also be eligible for HMGP funding if the county is declared under a wildfire disaster.

Georgia Forestry Commission: Plowing and prescribed burning assistance, as well as forest mastication, can be obtained from the GFC as a low-cost option for mitigation efforts.

The Georgia Forestry Commission Firewise Community Mitigation Assistance Grants – Nationally recognized Firewise Communities can receive up to \$5000 grants to help address potential wildfire risk reduction projects. Grant submission can be made through local Georgia Forestry Commission offices or your Regional Wildfire Prevention Specialist.

The International Association of Fire Chiefs (IAFC) and American International Group, Inc. (AIG) offer grants to assist local fire departments in establishing or enhancing their community fuels mitigation programs while educating members of the community about community wildfire readiness and encouraging personal action.

X. GLOSSARY

Community-At-Risk -A group of two or more structures whose proximity to forested or wildland areas places homes and residents at some degree of risk.

Critical Facilities – Buildings, structures or other parts of the community infrastructure that require special protection from an approaching wildfire.

CWPP – The Community Wildfire Protection Plan.

Defensible Space – The immediate landscaped area around a structure (usually a minimum of 30 ft.) kept "lean, clean and green" to prevent an approaching wildfire from igniting the structure.

Dry Hydrant - A non-pressurized pipe system permanently installed in existing lakes, ponds and streams that provides a suction supply of water to a fire department tank truck.

FEMA – The Federal Emergency Management Agency whose mission is to support our citizens and first responders to ensure that as a nation we work together to build, sustain, and improve our capability to prepare for, protect against, respond to, recover from, and mitigate all hazards.

Fire Adapted Community – A community fully prepared for its wildfire risk by taking actions to address safety, homes, neighborhoods, businesses and infrastructure, forest, parks, open spaces, and other community assets.

Firewise Program -A national initiative with a purpose to reduce structural losses from wildland fires.

Firewise Community/USA – A national recognition program for communities that take action to protect themselves from wildland fire. To qualify a community must have a wildfire risk assessment by the Georgia Forestry Commission, develop a mitigation action plan, have an annual firewise mitigation/education event, have dedicated firewise leadership, and complete the certification application.

Fuels – All combustible materials within the wildland/urban interface or intermix including, but not limited to, vegetation and structures.

Fuel Modification – Any manipulation or removal of fuels to reduce the likelihood of ignition or the resistance to fire control.

Hazard & Wildfire Risk Assessment – An evaluation to determine an area's (community's) potential to be impacted by an approaching wildland fire.

Healthy Forests Initiative - Launched in August 2002 by President Bush (following passage of the Healthy Forests Restoration Act by Congress) with the intent to reduce the risks severe wildfires pose to people, communities, and the environment.

Home Ignition Zone (Structure Ignition Zone) - Treatment area for wildfire protection. The "zone" includes the structure(s) and their immediate surroundings from 0-200 ft.

Mitigation – An action that moderates the severity of a fire hazard or risk.

National Fire Plan – National initiative, passed by Congress in the year 2000, following a landmark wildland fire season, with the intent of actively responding to severe wildland fires and their impacts to communities while ensuring sufficient firefighting capacity for the future.

National Fire Protection Association (NFPA) - An international nonprofit organization established in 1896, whose mission is to reduce the worldwide burden of fire and other hazards on the quality of life by providing and advocating consensus codes and standards, research, training, and education.

National Wildfire Preparedness Day – Started in 2014 by the National Fire Protection Association as a day for communities to work together to prepare for the approaching wildfire season. It is held annually on the first Saturday in May.

Prescribed Burning (prescribed fire) –The use of planned fire that is deliberately set under specific fuel and weather condition to accomplish a variety of management objectives and is under control until it burns out or is extinguished.

Ready, Set, Go - A program fire services use to help homeowners understand wildfire preparedness, awareness, and planning procedures for evacuation.

Southern Group of State Foresters – Organization whose members are the agency heads of the forestry agencies of the 13 southern states, Puerto Rico and the Virgin Islands.

Stakeholders—Individuals, groups, organizations, businesses or others who have an interest in wildland fire protection and may wish to review and/or contribute to the CWPP content.

Wildfire or Wildland Fire – An unplanned and uncontrolled fire spreading through vegetative fuels.

Wildland/Urban Interface - The presence of structures in locations in which the authority having jurisdiction (AHJ) determines that topographical features, vegetation, fuel types, local weather conditions and prevailing winds result in the potential for ignition of the structures within the area from flames and firebrands from a wildland fire (NFPA 1144, 2008 edition.

XI. SOURCES OF INFORMATION

Publications/Brochures/Websites:

- FIREWISE materials can be ordered at www.firewise.org
- Georgia Forestry Commission www.georgiafirewise.org
- Examples of successful wildfire mitigation programs can be viewed at the website for National Database of State and Local wildfire Hazard Mitigation Programs sponsored by the U.S. Forest Service and the Southern Group of State Foresters www.wildfireprograms.com
- Information about a variety of interface issues (including wildfire) can be found at the USFS website for Interface South: www.interfacesouth.org
- Information on codes and standards for emergency services including wildfire can be found at www.nfpa.org
- Information on FEMA Assistance to Firefighters Grants (AFG) can be found at www.firegrantsupport.com
- Information on National Fire Plan grants can be found at http://www.federalgrantswire.com/national-fire-plan--rural-fire-assistance.html
- Southern Wildfire Risk Assessment website SouthWRAP www.SouthernWildfireRisk.com
- Fire Adapted Communities www.fireadapted.org
- Ready, Set, Go www.wildlandfirersg.org
- National Wildfire Preparedness Day www.wildfireprepday.org

Appended Documents:

Quitman County Southern Wildfire Risk Assessment Summary Report (SWRA)

All files that make up this plan are available in an electronic format from the Georgia Forestry Commission.



Georgia Forestry Commission 5645 Riggins Mill Rd. Dry Branch, Ga. 31020

1-800-GA-TREES www.GaTrees.org

The Georgia Forestry Commission provides leadership, service, and education in the protection and conservation of Georgia's forest resources.

An Equal Opportunity Employer and Service Provider