GEORGIA FORESTRY C O M M I S S I O N



A Program of the Georgia Forestry Commission with support from the U.S. Forest Service

Community Wildfire Protection Plan An Action Plan for Wildfire Mitigation and Conservation of Natural Resources

Wheeler County, Georgia



JUNE 2018

Prepared by; Michael Henderson, Chief Ranger, Wheeler County Will Fell, CWPP Specialist (Initial plan 2011) Beryl Budd, Wildfire Prevention Specialist (Revised plan 2018)

Georgia Forestry Commission 441 E. GA Hwy 30 Alamo, GA 30411

The following report is a collaborative effort among various entities; the representatives listed below comprise the core decision-making team responsible for this report and mutually agree on the plan's contents:

Steve Adams Wheeler County EMA Director/Fire Coordinator (912) 568-7007 adamsema@windstream.net

David Jones Fire Chief Alamo FD (478) 279-1219 davidjones08@hotmail.com

Michael Henderson Chief Ranger, Wheeler County Forestry Unit (912) 568-7213 <u>mhenderson@gfc.state.ga.us</u>

Chris Pickle Firefighter (912) 568-7721 chrispickle@yahoo.com Keith McNeal Chairman, Wheeler Co Commission (912) 568-7135

Craig Adams Fire Chief Springhill FD (912) 209-1228 springhillfire@gtconline.com

Franklin Turner Fire Chief (912) 923-5734

Lee Pickle Firefighter (912) 568-7721

PLAN CONTENTS

PREFACE

I.	Objectives5
II.	Community Collaboration
III.	County & Wildfire History
IV.	County Base Maps
V.	Community Wildfire Risk Assessment
VI.	Southern Wildfire Risk Assessment & Risk Hazard Maps
VII.	Prioritized Mitigation Recommendations
VIII.	Action Plan
IX.	Mitigation Assistance & Grant Funding
X.	Glossary
XI.	Sources of Information
App	ended Documents:
	Wheeler County Southern Wildfire Risk Assessment Summary Report (SWRA)
	whether County Southern whether Kisk Assessment Summary Report (SWRA)

NFPA 1141 Standard for Fire Protection Infrastructure for Land Development in Suburban and Rural Areas.

Preface

The extreme weather conditions that are conducive to wildfire disasters (usually a combination of extended drought, low relative humidity and high winds) can occur in this area of Georgia as infrequently as every 10-15 years. This is not a regular event, but as the number of homes that have been built in or adjacent to forested or wildland areas increases, it can turn a wildfire under these weather conditions into a major disaster. Wildfires move fast and can quickly overwhelm the resources of even the best equipped fire department. Advance planning can save lives, homes and businesses.

This Community Wildfire Protection Plan (CWPP) includes a locally assessed evaluation of the wildland urban interface areas of the county, looking at the critical issues regarding access to these areas, risk to properties from general issues such as building characteristics and "fire wise" practices and response from local firefighting resources. It further incorporates a locally devised action plan to mitigate these risks and hazards though planning, education and other avenues that may become available to address the increasing threat of wildland fire. The CWPP does not obligate the county financially in any way, but instead lays a foundation for improved emergency response if and when grant funding is available to the county.

The Plan is provided at no cost to the county and can be very important for county applications for hazard mitigation grant funds through the National Fire Plan, FEMA mitigation grants and Homeland Security. Under the Healthy Forest Restoration Act (HFRA) of 2003, communities (counties) that seek grants from the federal government for hazardous fuels reduction work are required to prepare a Community Wildfire Protection Plan.

This plan will:

- Enhance public safety
- Raise public awareness of wildfire hazards and risks
- Educate homeowners on how to reduce home ignitability
- Build and improve collaboration at multiple levels

The public does not have to fall victim to this type of disaster. Homes (and communities) can be designed, built and maintained to withstand a wildfire even in the absence of fire equipment and firefighters on the scene. It takes planning and commitment at the local level before the wildfire disaster occurs and that is what the Community Wildfire Protection Plan is all about.

I. OBJECTIVES

The mission of the following report is to set clear priorities for the implementation of wildfire mitigation in Wheeler County. The plan includes prioritized recommendations for the appropriate types and methods of fuel reduction and structure ignitability reduction that will protect this community and its essential infrastructure. It also includes a plan for wildfire suppression. Specifically, the plan includes community-centered actions that will:

- Educate citizens on wildfire, its risks, and ways to protect lives and properties,
- Support fire rescue and suppression entities,
- Focus on collaborative decision-making and citizen participation,
- Develop and implement effective mitigation strategies, and
- Develop and implement effective community ordinances and codes.

II. COMMUNITY COLLABORATION

The core team convened on February 17th, 2011 to assess risks and develop the Community Wildfire Protection Plan. The group is comprised of representatives from local government, local fire authorities, and the state agency responsible for forest management. Below are the groups included in the task force:

Wheeler County Board of Commissioners Wheeler County EMA Wheeler County Volunteer Fire Depts. City of Alamo FD City of Glenwood FD Georgia Forestry Commission

It was decided to conduct community assessments on the basis individual fire districts in the county. The chiefs of the fire departments in the county assessed their districts and reconvened on March 5th, 2011 for the purpose of completing the following:

Risk Assessment	Assessed wildfire hazard risks and prioritized mitigation actions.			
Fuels Reduction	Identified strategies for coordinating fuels treatment projects.			
Structure Ignitability	Identified strategies for reducing the ignitability of structures within the Wildland interface.			
Emergency Management	Forged relationships among local government and fire districts and developed/refined a pre-suppression plan.			
Education and Outreach	Developed strategies for increasing citizen awareness and action and to conduct homeowner and community leader workshops.			

III. COUNTY HISTORY & WILDFIRE HISTORY

Wheeler County



Georgia's 148th county, Wheeler County, located in the central part of the state, was created from Montgomery County in 1912. The 298-square-mile county is named after Joseph Wheeler, a general who served in the Confederate cavalry during the Civil War (1861-65) and later in the Spanish-American War (1898). The area's first inhabitants were Indians of the Lower Creek Nation. Most of the first white settlers to the region came shortly after the end of the American Revolution (1775-83); many were from North Carolina. Wheeler County is located in the "three rivers" area, framed on the west by the Little Ocmulgee River, on the east by the Oconee River, and on the south by the Ocmulgee River.

The county seat is Alamo, which established its post office in 1890. It was incorporated in 1909. The name, honoring the Alamo mission in Texas, was suggested by Christina McCrae Brightto, daughter of Judge John McCrae, a prominent local landowner and future state senator. (Originally "McCrae" had been suggested as an appropriate name for the new town, but it was found to be in use elsewhere.)*Alamo* is Spanish for cottonwood or poplar. The first mayor of Alamo was J. M. Fordham.

The first location for Wheeler County's court sessions is unknown. The first official courthouse was built in 1914. It burned down in 1916 and was replaced a year later by the current courthouse, which was completely restored in 1961. The only other incorporated town in the county is Glenwood, incorporated in 1908.



Railroad service came to the area in 1890, when the Savannah, Americus, and Montgomery Railroad (later the Seaboard Air Line Railway) extended its line from Abbeville to Lyons, traversing what became Wheeler County. Alamo developed around a railroad depot on this line, and the growth of both Alamo and Glenwood led inhabitants to petition for the division from Montgomery County, which led to the new county.

From its earliest days, sawmilling and the production of naval stores were principal economic mainstays in Wheeler County, which remains covered with forest. In 2005 nearly 60 percent of the county's employed residents worked outside the county. Those who work in the county are chiefly employed in the educational, health, and social services sector. According to the 2000 U.S. census, the population of Wheeler County is 6,179 (64.6 percent white, 33.2 percent black, and 3.5 percent Hispanic). The population increased 26 percent since 1990.

Elizabeth B. Cooksey, Savannah, Courtesy New Georgia Encyclopedia

Wildfire History

Wheeler County located deep in south central Georgia, is still 79% forested, despite an agricultural presence scattered throughout the county. Perhaps with the exception of the large blocks of woodlands in the areas along the Ocmulgee and Oconee Rivers, there are homes and communities scattered throughout the county. The risks and hazards from the wildland urban interface are fairly general and substantial throughout the county even on the edges of the two incorporated cities.

Wheeler County is protected by organized fire departments within the cities of Alamo and Glenwood, along with three volunteer departments in the unincorporated areas, Springhill, Crossroads and Stuckey. The Georgia Forestry Commission maintains a county protection unit located two and a half miles east of Alamo on US Hwy 280 to respond to wildfires throughout the county. The cities of Alamo and Glenwood are serviced by pressurized water systems with hydrants available.

Over the past forty three years, Wheeler County has averaged 63 reported wildland fires per year, burning an average of 255 acres per year. Using more recent figures over the past 10 years, this average has decreased to 57 fires per year and 148 acres burned annually.

Over the past 10 years, the leading cause of these fires was Debris Burning and Machine Use causing 36% and 32% respectively of the fires and 45% and 11% respectively of the acres burned. Over the past 10 years records show that over 9% of the debris fires originated from residential burning. Forestry and agricultural operations accounted for many of the debris fires.

Acreage Burned /Number of Fires by Fire Cause For Wheeler County For FY 2007-2016							
Fire Cause	Acreage Burned	Number of Fires					
Campfire	39.65	32					
Children	2.68	10					
Debris Burning	665.36	204					
Incendiary	80.25	38					
Lightning	254.33	25					
MachineUse	165.34	185					
Miscellaneous	242.35	62					
Railroad	0.00	0					
Smoking	3.52	11					
Undetermined	31.32	4					
Total	1,484.80	571					

County = Wheeler	Cause	Fires	Acres	Fires 5 Yr Avg	Acres 5 Yr Avg
<u>Campfire</u>	Campfire	6	3.39	2.40	1.33
<u>Children</u>	Children	1	1.00	0.40	0.21
Debris: Ag Fields, Pastures, Orchards, Etc	Debris: Ag Fields, Pastures, Orchards, Etc	1	0.45	1.40	1.35
Debris: Construction Land Clearing	Debris: Construction Land Clearing	0	0.00	0.20	0.11
Debris: Escaped Prescribed Burn	Debris: Escaped Prescribed Burn	13	34.94	5.00	9.72
Debris: Household Garbage	Debris: Household Garbage	0	0.00	0.20	2.00
Debris: Other	Debris: Other	4	46.20	2.00	29.51
Debris: Residential, Leafpiles, Yard, Etc	Debris: Residential, Leafpiles, Yard, Etc	5	0.74	3.00	9.33
Debris: Site Prep - Forestry Related	Debris: Site Prep - Forestry Related	7	14.79	5.40	10.95
Incendiary	Incendiary	4	7.48	2.20	3.82
<u>Lightning</u>	Lightning	6	391.74	2.40	86.77
Machine Use	Machine Use	4	3.15	5.20	4.49
Miscellaneous: Cutting/Welding/Grinding	Miscellaneous: Cutting/Welding/Grinding	1	0.10	0.20	0.02
Miscellaneous: Firearms/Ammunition	Miscellaneous: Firearms/Ammunition	1	0.10	0.20	0.02
Miscellaneous: Other	Miscellaneous: Other	2	1.87	3.00	2.49
Miscellaneous: Power lines/Electric fences	Miscellaneous: Power lines/Electric fences	6	2.27	5.80	35.76
Miscellaneous: Structure/Vehicle Fires	Miscellaneous: Structure/Vehicle Fires	1	0.55	1.40	0.57
Miscellaneous: Woodstove Ashes	Miscellaneous: Woodstove Ashes	0	0.00	0.20	0.30
<u>Undetermined</u>	Undetermined	0	0.00	0.80	6.26
Totals for County: Wheeler Year: 2017		62	508.77	41.40	205.02

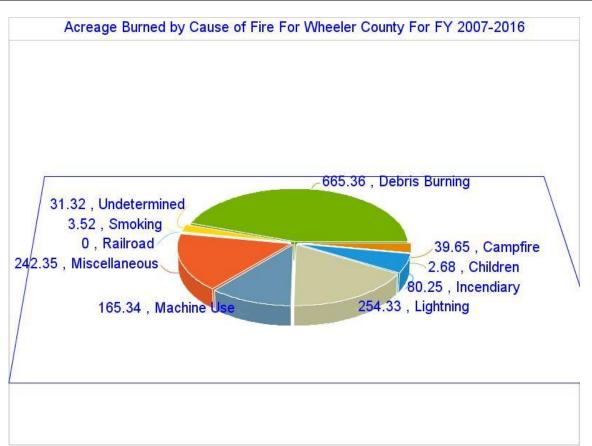
The table below is wildfire data for the last complete fiscal year 2017 (July 1, 2016 thru June 30, 2017).

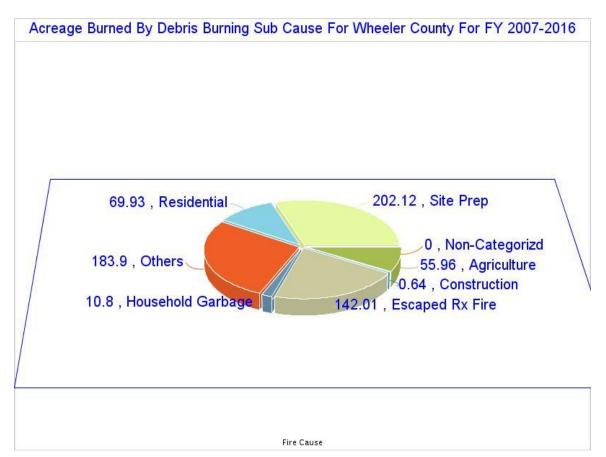
	Acreage Burned /Number of Fires For Wheeler County For FY 2007-2016								
Year	Acreage Burned	Number of Fires	Average Size	Statewide Average Size					
2007	239.30	87	2.75	18.64					
2008	95.42	73	1.31	4.56					
2009	181.39	67	2.71	3.90					
2010	22.00	24	.92	3.93					
2011	135.71	104	1.30	17.56					
2012	294.63	71	4.15	5.08					
2013	59.03	50	1.18	4.53					
2014	326.95	37	8.84	5.02					
2015	97.54	38	2.57	4.42					
2016	32.83	20	1.64	6.29					

The 10 year wildfire data (FY2007–FY2016) for Wheeler County is on the following pages 9-12.

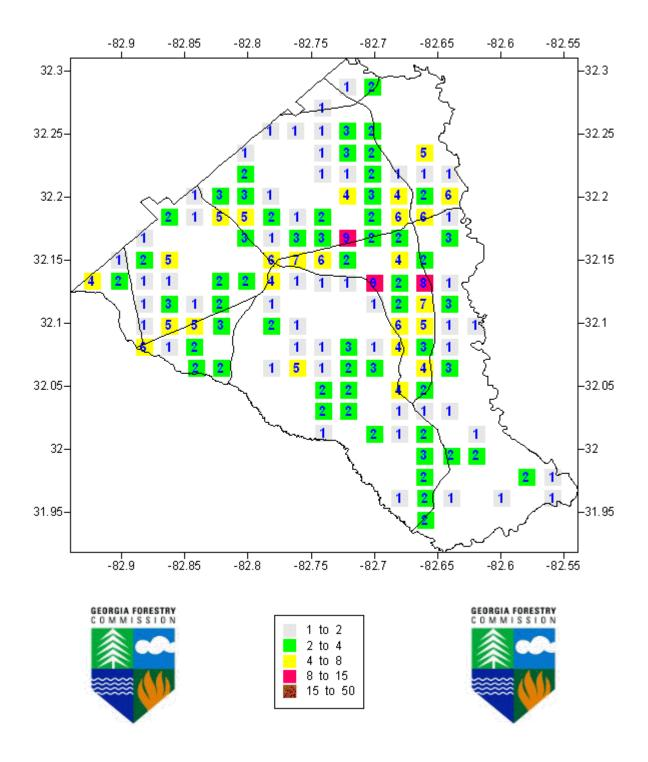
Number of Fires by Cause for Wheeler County for FY 2007 to 2016

Year	Campfire	Children	Debris Burning	Incendiary	Lightning	Machine Use	Miscellaneous	Railroad	Smoking
2007	6	3	29	14	7	20	4	0	4
2008	2	2	22	5	3	37	1	0	1
2009	6	0	26	6	2	23	2	0	2
2010	2	0	8	3	0	10	1	0	0
2011	6	3	36	2	4	44	6	0	3
2012	4	1	27	1	3	29	5	0	1
2013	1	0	17	1	3	7	21	0	0
2014	1	0	18	2	0	7	9	0	0
2015	4	0	12	4	2	5	11	0	0
2016	0	1	9	0	1	3	6	0	0

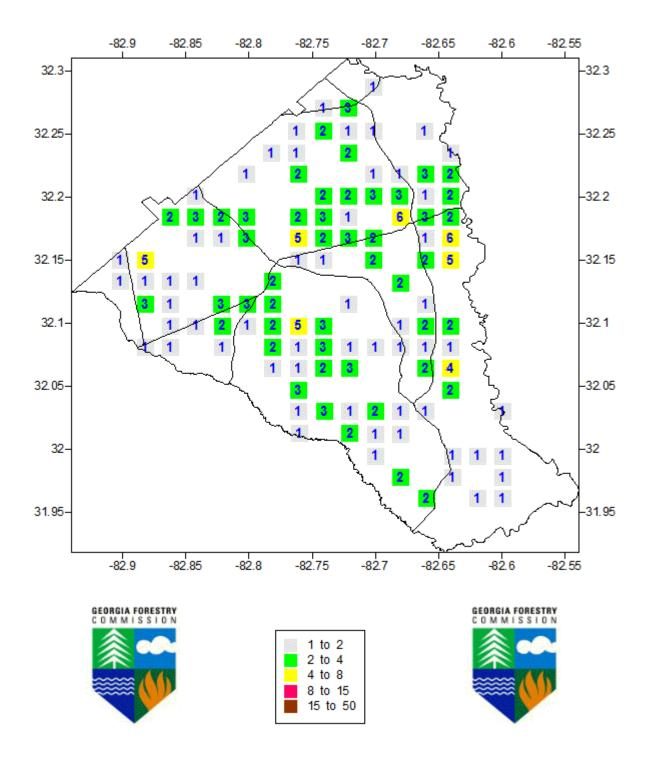




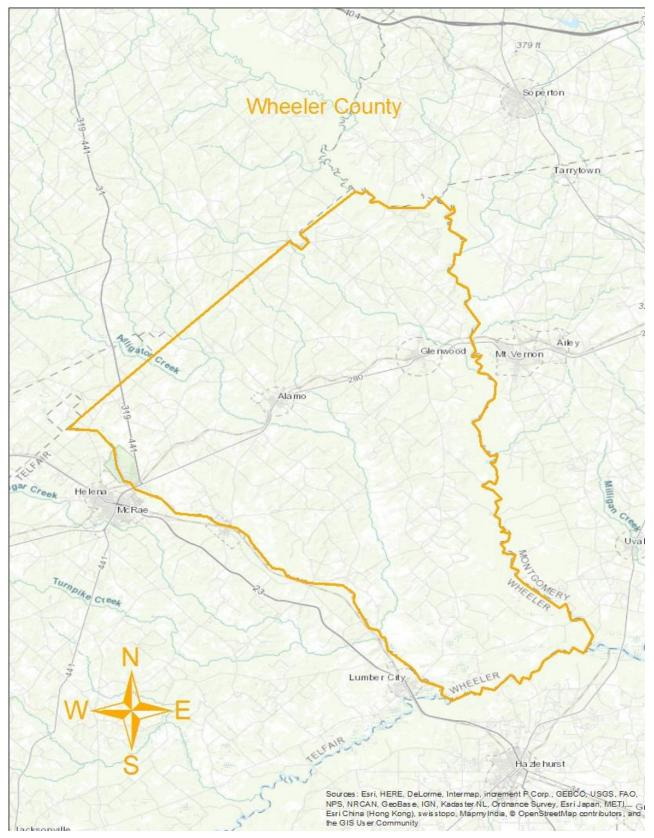
Fire Occurrence Map for Wheeler County for Fiscal Year 2007-2011

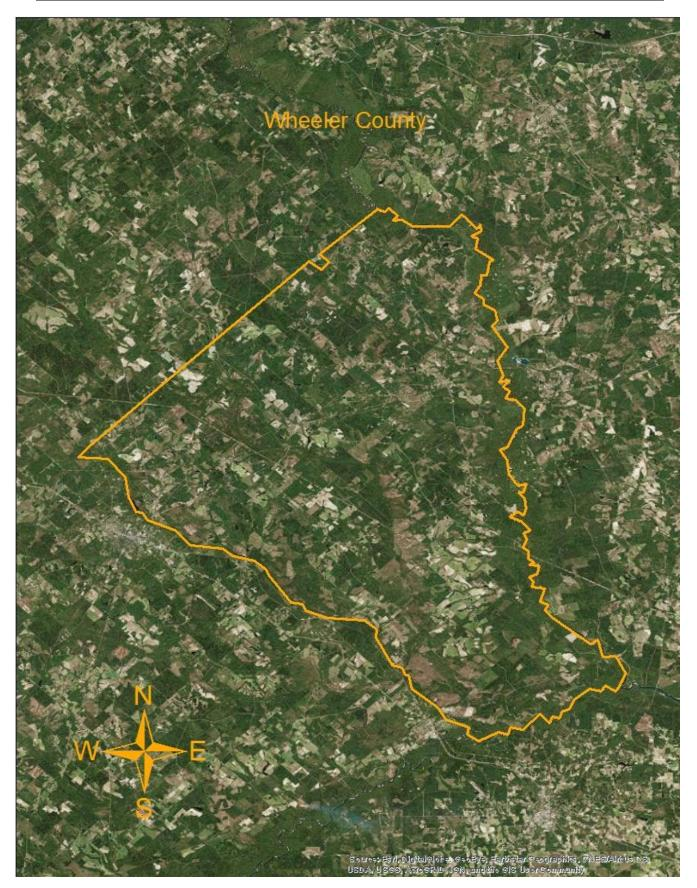


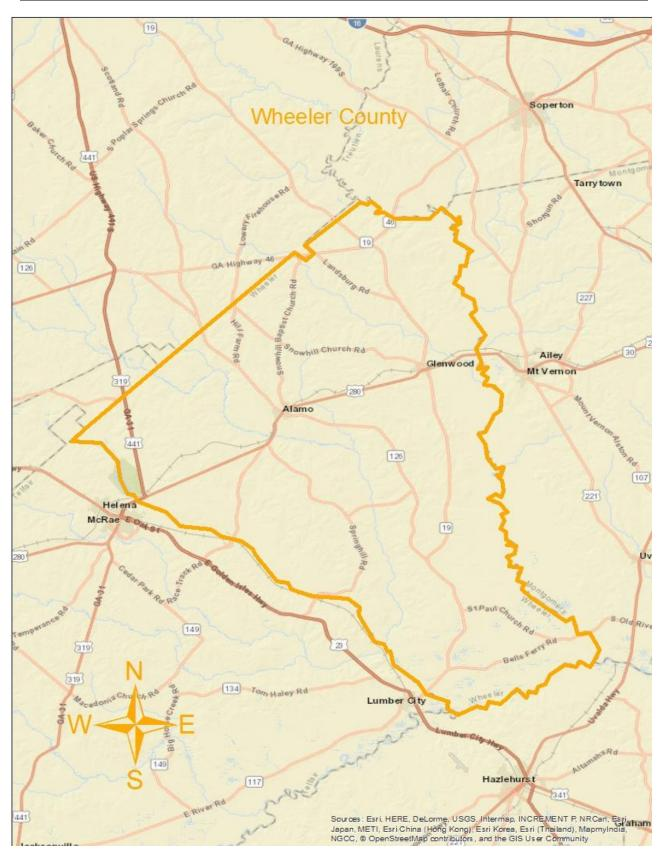
Fire Occurrence Map for Wheeler County for Fiscal Year 2012-2016



IV. COUNTY BASE MAPS







V. COMMUNITY WILDFIRE RISKASSESSMENT

The Wildland-Urban Interface

There are many definitions of the Wildland-Urban Interface (WUI), however from a fire management perspective it is commonly defined as an area where structures and other human development meet or intermingles with undeveloped wildland or vegetative fuels. As fire is dependent on a certain set of conditions, the National Wildfire Coordinating Group has defined the wildland-urban interface as a set of conditions that exists in or near areas of wildland fuels, regardless of ownership. This set of conditions includes type of vegetation, building construction, accessibility, lot size, topography and other factors such as weather and humidity. When these conditions are present in certain combinations, they make some communities more vulnerable to wildfire damage than others. This "set of conditions" method is perhaps the best way to define wildland-urban interface areas when planning for wildfire prevention, mitigation, and protection activities.

There are three major categories of wildland-urban interface. Depending on the set of conditions present, any of these areas may be at risk from wildfire. A wildfire risk assessment can determine the level of risk.

- 1. **"Boundary" wildland-urban interface** is characterized by areas of development where homes, especially new subdivisions, press against public and private wildlands, such as private or commercial forest land or public forests or parks. This is the classic type of wildland-urban interface, with a clearly defined boundary between the suburban fringe and the rural countryside.
- 2. **"Intermix" wildland-urban interface** areas are places where improved property and/or structures are scattered and interspersed in wildland areas. These may be isolated rural homes or an area that is just beginning to go through the transition from rural to urban land use.
- 3. **"Island" wildland-urban interface**, also called occluded interface, are areas of wildland within predominately urban or suburban areas. As cities or subdivisions grow, islands of undeveloped land may remain, creating remnant forests. Sometimes these remnants exist as parks, or as land that cannot be developed due to site limitations, such as wetlands.

Wildland Urban Interface Hazards

Firefighters in the wildland urban interface may encounter hazards other than the fire itself, such as hazardous materials, utility lines and poor access.

Hazardous Materials

• Common chemicals used around the home may be a direct hazard to firefighters from a flammability, explosion potential and/or vapors or off gassing. Such chemicals include paint, varnish and other flammable liquids, fertilizer, pesticides, cleansers, aerosol cans, fireworks, batteries and ammunition. In addition, some common household products such as plastics may give off very toxic fumes when they burn. Stay out of smoke from burning structures and any unknown sources such as trash piles.

Illicit Activities

• Marijuana plantations or drug production labs may be found in the wildland urban interface areas. Extremely hazardous materials such as propane tanks and flammable/toxic chemicals may be encountered.

Propane Tanks

• Both large (household size) and small (gas grill size) liquefied propane gas (LPG) tanks can present hazards to firefighters, including explosion. See the "LPG Tank Hazards" discussion for details

Utility Lines

• Utility Lines may be located above and below ground and may be cut or damaged by tools or equipment. Don't spray water on utility lines or boxes. Underground natural gas lines can be extremely hazardous to firefighters.

Septic Tanks and Fields

• Below ground structures may not be readily apparent and may not support the weight of engines or other equipment.

New Construction Materials

• Many new construction materials have comparatively low melting points and may "off- gas" extremely hazardous vapors. Plastic decking materials that resemble wood are becoming more common and may begin softening and losing structural strength at 180 degrees F, though they normally do not sustain combustion once direct flame is removed. However if they continue to burn they exhibit the characteristics of flammable liquids.

Pets and Livestock

• Pets and livestock may be left when residents evacuate and will likely be highly stressed making them more inclined to bite and kick. Firefighters should not put themselves at risk to rescue pets or livestock.

Evacuation Occurring

• Firefighters may be taking structural protect actions while evacuations of residents are occurring. Be very cautious of people driving erratically. Distraught residents may refuse to leave their property and firefighters may need to disengage from fighting fire to contact law enforcement officers for assistance. In most jurisdictions firefighters do not have the authority to force evacuations. Firefighters should not put themselves at risk trying to protect someone who will not evacuate!

Limited Access

• Narrow one-lane roads with no turn around room, inadequate or poorly maintained bridges and culverts are frequently found in wildland urban interface areas. Access should be sized up and an evacuation plan for all emergency personnel should be developed.



Wildland Urban Interface (WUI) is described as the area where structures and other human improvements meet and intermingle with undeveloped wildland or vegetative fuels.

The wildland fire risk assessments conducted in 2011 by the Wheeler County Fire Departments returned a number of communities in the moderate to high range. The risk assessment instrument used to evaluate wildfire hazards to Wheeler County's WUI was the Hazard and Wildfire Risk Assessment Checklist. The instrument takes into consideration accessibility, vegetation (based on fuel models), roofing assembly, building construction, and availability of fire protection resources, placement of gas and electric utilities, and additional rating factors. The following factors contributed to the wildfire hazard scores for Wheeler County:

- Unpaved roads and private driveways
- Narrow roads without drivable shoulders
- Dead end roads without "turnarounds"
- Minimal defensible space around structures
- Homes with wooden siding
- Unmarked septic tanks in yards
- Lack of pressurized or non-pressurized water systems available
- Large, adjacent areas of forest or wildlands
- Heavy fuel buildup in adjacent wildlands
- Undeveloped lots comprising half the total lots in many rural communities.
- High occurrence of wildfires in the several locations
- Lack of homeowner or community organizations

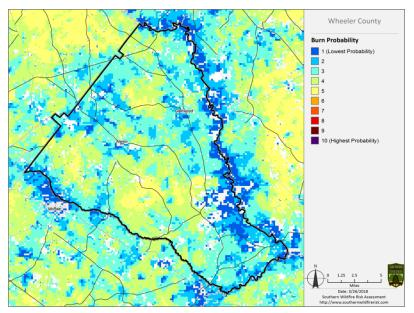
Area/ Community	Fire District	Community Access	Surrounding Vegetation	Bldg Construction	Fire Protection	Utilities	Add. Factors	Score	Hazard Rating
Alamo	Alamo	3	15	15	9	9	5	56	Moderate
Glenwood	Glenwood	5	15	15	9	9	3	56	Moderate
Stuckey	Stuckey	10	15	15	22	9	12	83	High
Springhill	Springhill	10	15	15	22	9	13	84	High
Crossroads	Crossroads	11	15	15	22	9	10	82	High
Shiloh	Springhill	11	15	15	22	9	13	85	High
Hope Church	Glennwood	10	15	15	22	9	13	84	High
Community Church	Alamo	11	5	15	22	9	13	75	High

Summary of Wheeler County Assessments

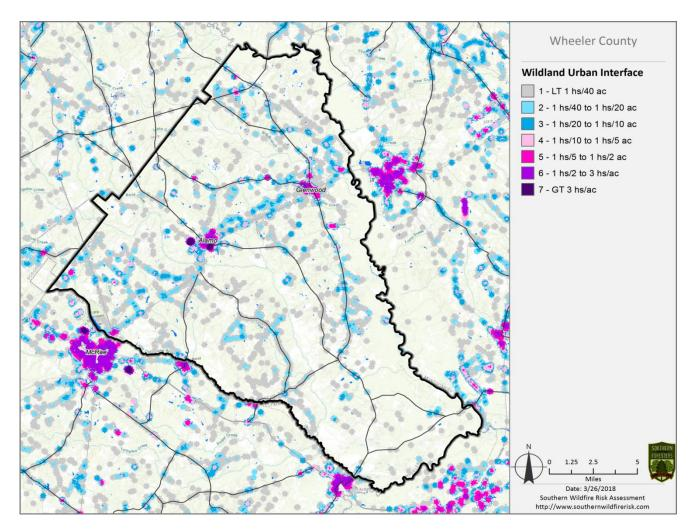
VI. SOUTHERN WILDFIRE RISK ASSESSMENT & RISK HAZARD MAPS

The Southern Wildfire Risk Assessment tool, developed by the Southern Group of State Foresters, was released to the public in July 2014. This tool allows users of the Professional Viewer application of the Southern Wildfire Risk Assessment (SWRA) web Portal (SouthWRAP) to define a specific project area and summarize wildfire related information for this area. A detailed risk summary report is generated using a set of predefined map products developed by the Southern Wildfire Risk Assessment project which have been summarized explicitly for the user defined project area. A risk assessment summary was generated for Wheeler County. The SouthWRAP (SWRA) products included in this report are designed to provide the information needed to support the following key priorities:

- Identify areas that are most prone to wildfire.
- Identify areas that may require additional tactical planning, specifically related to mitigation projects and Community Wildfire Protection Planning.
- Provide the information necessary to justify resource, budget and funding requests.
- Allow agencies to work together to better define priorities and improve emergency response, particularly across jurisdictional boundaries.
- Define wildland communities and identify the risk to those communities.
- Increase communication and outreach with local residents and the public to create awareness and address community priorities and needs.
- Plan for response and suppression resource needs.
- Plan and prioritize hazardous fuel treatment programs.

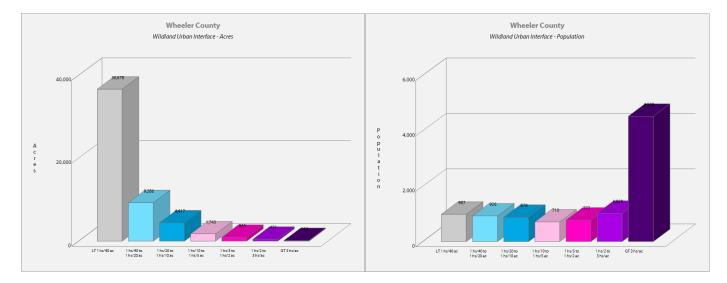


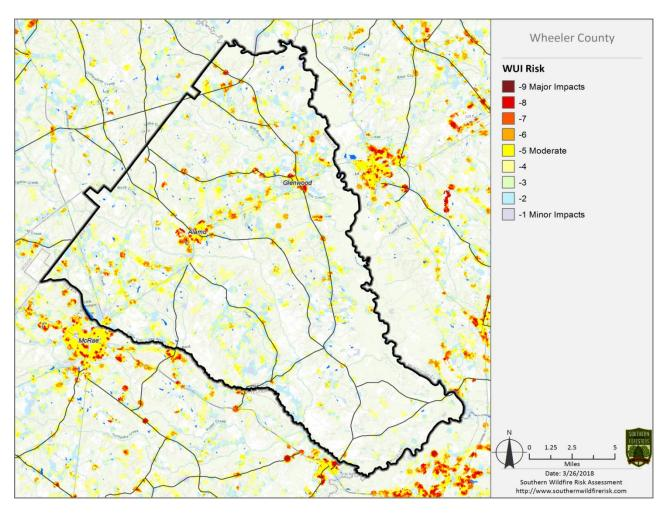
Burn Probability map from the Wheeler County SWRA



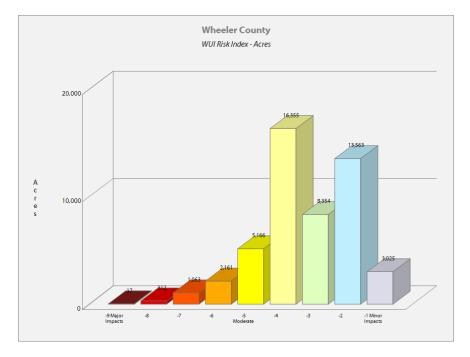
Above: Wildland Urban Interface (WUI) map

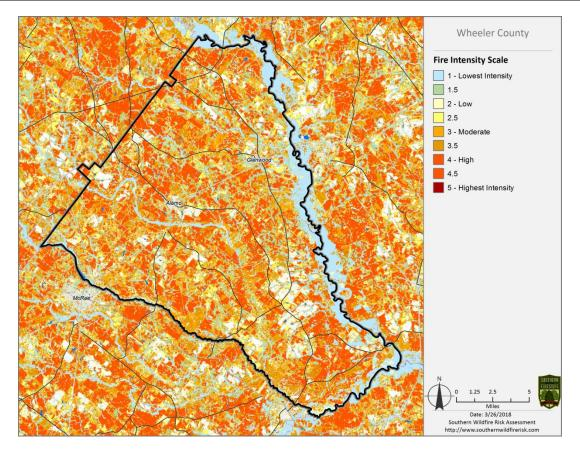
Below: WUI Acres (left) WUI Population (right)



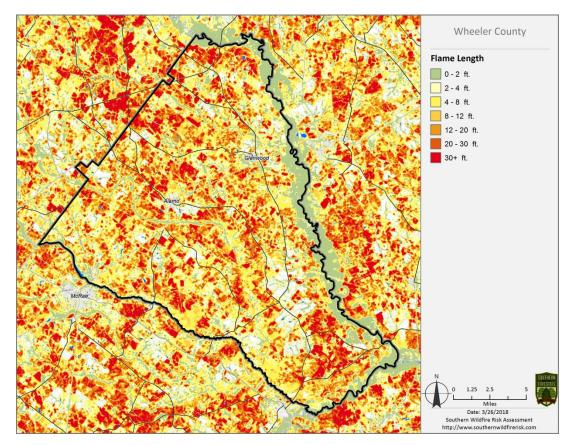


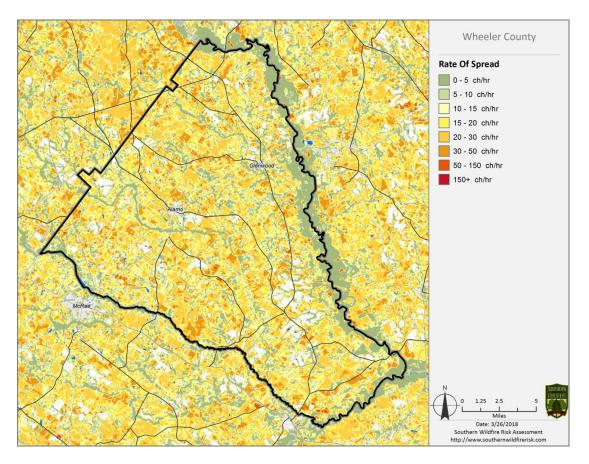
Above: Wildland Urban Interface (WUI) Risk map Below: WUI Risk Acres Index



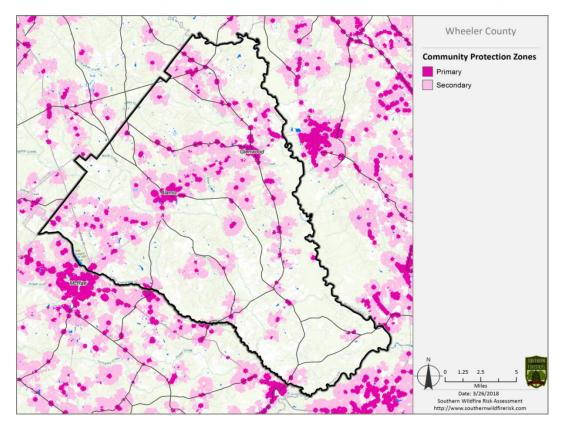


Above: Fire Intensity Scale map Below: Flame Length map





Above: Rate of Spread map Below: Community Protection Zones map



VII. PRIORITIZED MITIGATION RECOMMENDATIONS

Executive Summary

As South Georgia continues to see increased growth from other areas seeking less crowded and warmer climes, new development will occur more frequently on forest and wildland areas. Wheeler County will have an opportunity to significantly influence the wildland fire safety of new developments. It is important that new development be planned and constructed to provide for public safety in the event of a wildland fire emergency.

Over the past 20 years, much has been learned about how and why homes burn during wildland fire emergencies. Perhaps most importantly, case histories and research have shown that even in the most severe circumstances, wildland fire disasters can be avoided. Homes can be designed, built and maintained to withstand a wildfire even in the absence of fire services on the scene. The national Firewise Communities program is a national awareness initiative to help people understand that they don't have to be victims in a wildfire emergency. The National Fire Protection Association has produced two standards for reference: NFPA 1144 Standard for Reducing Structure Ignition Hazards from Wildland Fire. 2008 Edition and NFPA 1141 Standard for Fire Protection Infrastructure for Land Development in Suburban and Rural Areas.

When new developments are built in the Wildland/Urban Interface, a number of public safety challenges may be created for the local fire services: (1) the water supply in the immediate areas may be inadequate for fire suppression; (2) if the Development is in an outlying area, there may be a longer response time for emergency services; (3) in a wildfire emergency, the access road(s) may need to simultaneously support evacuation of residents and the arrival of emergency vehicles; and (4) when wildland fire disasters strike, many structures may be involved simultaneously, quickly exceeding the capability of even the best equipped fire departments.

The following recommendations were developed by the Wheeler County CWPP Core team as a result of surveying and assessing fuels and structures and by conducting meetings and interviews with county and city officials. A priority order was determined based on which mitigation projects would best reduce the hazard of wildfire in the assessment area.



Prescribed burning is a best management practice to reduce hazardous fuel buildup. The Georgia Forestry Commission can assist by developing a prescribed burning plan, installation of firebreaks, and can provide equipment standby and burning assistance when personnel are available. Forestry contractors can also provide this service.

Primary Protection for Community and Its Essential Infrastructure					
Treatment AreaTreatment TypesTreatment Method(s)					
1. All Structures	Create minimum of 30- feet of defensible space**	Trim shrubs and vines to 30 feet from structures, trim overhanging limbs, replace flammable plants near homes with less flammable varieties, remove vegetation around chimneys.			
2. Applicable Structures	Reduce structural ignitability**	Clean flammable vegetative material from roofs and gutters, store firewood appropriately, install skirting around raised structures, store water hoses for ready access, and replace pine straw and mulch around plantings with less flammable landscaping materials.			
3. Community Hazards	Underground power service	Work with GA Power and EMC's to encourage new underground service to rural homes.			
4. Driveway Access	Right of Way Clearance	Maintain vertical and horizontal clearance for emergency equipment. See that adequate lengths of culverts are installed to allow emergency vehicle access.			
5. Road Access	Identify needed road improvements	As roads are upgraded, widen to minimum standards with at least 50 foot diameter cul de sacs or turn arounds.			
6. Codes and Ordinances	Examine existing codes and ordinances. International Wildland Urban Interface Code (IWUIC)	Amend and enforce existing building codes as they relate to skirting, propane tank locations, public nuisances (trash/debris on property), Property address marking standards and other relevant concerns Review the need for subdivision and development ordinances for public safety concerns. Enforce uniform addressing ordinance.			
7. Law Enforcement	Traffic control	Work with local law enforcement to better control non essential traffic during fire emergencies.			

Proposed Community Hazard and Structural Ignitability Reduction Priorities

Treatment Area	Treatment Types	Treatment Method(s)
1. Adjacent WUI Lands	Reduce hazardous fuels	Encourage prescribed burning for private landowners and industrial timberlands particularly adjacent to residential areas. Seek grant for mowing or prescribed burning in WUI areas.
2. Railroad Corridors	Reduce hazardous fuels	Encourage railroads to better maintain their ROW eliminating brush and grass through herbicide and mowing. Maintain firebreaks along ROW adjacent to residential areas.
3. Existing Fire Lines	Reduce hazardous fuels	Clean and re-harrow existing lines. Utilize forestry equipment and mastication to reduce fuels near structures in high risk areas.
Proposed Improved Co	mmunity Wildland Fire Res	ponse Priorities
1. Water Sources	Dry Hydrants	Inspect, maintain and improve access to existing dry hydrants. Add signage along road to mark the hydrants. Locate additional dry hydrants as needed. Need improved drafting equipment and turbo draft pumps and hose.
2. Fire Stations	Equipment	Wildland hand tools. Lightweight Wildland PPE Gear.
3. Water Handling	Tankers	Investigate need for tankers for rural stations.
4. Road Names	Road Signage	Improved Road Signage at Crossroads. "Dead End" or "No Outlet" Tags on Road Signs
5. Personnel	Training	Obtain Wildland Fire Suppression training for Fire Personnel.

Proposed Education and Outreach Priorities

1. Conduct "How to Have a Firewise Home" Workshop for Wheeler County Residents

Set up and conduct a workshop for homeowners that teach the principles of making homes and properties safe from wildfire. Topics for discussion include defensible space, landscaping, building construction, etc. Workshop will be scheduled for evenings or weekends when most homeowners are available and advertised through local media outlets. Target local schools, community groups and local senior centers.

Distribute materials promoting firewise practices and planning through local community and governmental meetings.

2. Conduct "Firewise" Workshop for Community Leaders

Arrange for GFC Firewise program to work with local community leaders and governmental officials on the importance of "Firewise Planning" in developing ordinances and codes as the county as the need arises. Identify "Communities at Risk" within the county for possible firewise community recognition.

3. Spring Clean-up Event (National Wildfire Preparedness Day is held annually1st Saturday in May)

Conduct clean-up event every spring involving the Georgia Forestry Commission, Wheeler County Fire Departments and community residents. Set up information table with educational materials and refreshments. Initiate the event with a morning briefing by GFC Firewise coordinator and local fire officials detailing plans for the day and safety precautions. Activities to include the following:

- Clean flammable vegetative material from roofs and gutters
- Trim shrubs and vines to 30 feet away from structures
- Trim overhanging limbs
- Clean hazardous or flammable debris from adjacent properties

Celebrate the work with a community cookout, with Community officials, GFC and Wheeler County Fire Departments discussing and commending the work accomplished.

4. Informational Packets

Develop and distribute informational packets to be distributed by realtors and insurance agents. Included in the packets are the following:

- Be Firewise Around Your Home
- Firewise Guide to Landscape and Construction
- Firewise Communities USA materials
- Ready Set Go materials
- Fire Adapted Community information

5. Wildfire Protection Display

Create and exhibit a display for the general public at local events. Display can be independent or combined with the Georgia Forestry Commission display.

Hold Open House at individual Fire Stations to promote Community Firewise Safety and develop community support and understanding of local fire departments and current issues.

6. Media

Invite the local news media to community "Firewise" functions for news coverage and regularly submit press releases documenting wildfire risk improvements in Wheeler County. Utilize radio and social media to reach new audiences.



Equipment, such as pictured above, can be practical to use for fuel reduction in areas where prescribed burning may not be possible. The Georgia Forestry Commission and private contractors can provide this service.

VIII. ACTION PLAN

Roles and Responsibilities

The following roles and responsibilities have been developed to implement the action plan:

Role	Responsibility					
Hazardous Fuels and Structural Ignitability Reduction						
Wheeler County WUI Fire Council	Create this informal team or council comprised of residents, GFC officials, Wheeler County Fire Department officials, a representative from the city and county governments along with EMA Director for Wheeler County. Meet periodically to review progress towards mitigation goals, appoint and delegate special activities, work with federal, state, and local officials to assess progress and develop future goals and action plans. Work with residents to implement projects and firewise activities.					
Key Messages to focus on	1 Defensible Space and Firewise Landscaping					
	2 Debris Burning Safety					
	3 Firewise information for homeowners					
	4 Prescribed burning benefits					
Communications objectives	 Create public awareness for fire danger and defensible space issues Identify most significant human cause fire issues Enlist public support to help prevent these causes Encourage people to employ fire prevention and defensible 					
	spaces in their communities.					
Target Audiences	 Homeowners, Homeowner Associations Forest Landowners and users Civic Groups School Groups 					
Methods	 News Releases Radio and TV PSA's for area stations and cable access channels and social media outreach Personal Contacts Key messages and prevention tips Visuals such as signs, brochures and posters 					

Spring Clean-up Day (National Wildfire Preparedness Day – 1 st Saturday in May)						
Event Coordinator Coordinate day's events and schedule, catering for cookout, guest attendance, and moderate activities the day of the day of the event.						
Event Treasurer	Collect funds from residents to cover food, equipment rentals, and supplies.					
Publicity Coordinator	Advertise event through neighborhood newsletter, letters to officials, and public service announcements (PSAs) for local media outlets. Publicize post-event through local paper and radio PSAs.					
Work Supervisor	Develop volunteer labor force of community residents; develop labor/advisory force from Georgia Forestry Commission, Wheeler County Fire Departments and Emergency Management Agency. Procure needed equipment and supplies. In cooperation with local city and county officials, develop safety protocol. Supervise work and monitor activities for safety the day of the event.					

Funding Needs

The following funding is needed to implement the action plan:

Project	Estimated Cost	Potential Funding Source(s)
1. Create a minimum of 30 feet of defensible space around structures	Varies	Residents will supply labor and fund required work on their own properties.
2. Reduce structural ignitability by cleaning flammable vegetation from roofs and gutters; appropriately storing firewood, installing skirting around raised structures, storing water hoses for ready access, replacing pine needles and mulch around plantings with less flammable material.	Varies	Residents will supply labor and fund required work on their own properties.
3. Amend codes and ordinances to provide better driveway access, increased visibility of house numbers, properly stored firewood, minimum defensible space brush clearance, required Class A roofing materials and skirting around raised structures, planned maintenance of community lots.	No Cost	To be adopted by city and county governments. Utilize International Wildland Urban Interface Code (IWUIC)
4. Spring Cleanup Day National Wildfire Preparedness Day	Varies	Community Business Donations. State Farm grants
5. Fuel Reduction Activities	\$35/acre	FEMA & USFS Grants

Assessment Strategy

To accurately assess progress and effectiveness for the action plan, the Wheeler County WUI Fire Council will implement the following:

- Annual wildfire risk assessment will be conducted to re-assess wildfire hazards and prioritize needed actions.
- Mitigation efforts that are recurring (such as mowing, burning, and clearing of defensible space) will be incorporated into an annual renewal of the original action plan.
- Mitigation efforts that could not be funded in the requested year will be incorporated into the annual renewal of the original action plan.
- Continuing educational and outreach programs will be conducted and assessed for effectiveness. Workshops will be evaluated based on attendance and post surveys that are distributed by mail 1 month and 6 months following workshop date.
- The Wheeler County WUI Council will publish an annual report detailing mitigation projects initiated and completed, progress for ongoing actions, funds received, funds spent, and in-kind services utilized. The report will include a "state of the community" section that critically evaluates mitigation progress and identifies areas for improvement. Recommendations will be incorporated into the annual renewal of the action plan.
- An annual survey will be distributed to residents soliciting information on individual mitigation efforts on their own property (e.g., defensible space). Responses will be tallied and reviewed at the next Wheeler County WUI Council meeting. Needed actions will be discussed and delegated.

This plan should become a working document that is shared by local, state, and federal agencies that will use it to accomplish common goals. An agreed-upon schedule for meeting to review accomplishments, solve problems, and plan for the future should extend beyond the scope of this plan. Without this follow up this plan will have limited value.

IX. MITIGATION ASSISTANCE & GRANT FUNDING

Community Protection Grant: US Forest Service sponsored prescribed fire program. Communities with "at-risk" properties that lie within ten miles of a National Forest, National Park Service or Bureau of Land Management tracts may apply with the Georgia Forestry Commission to have their land prescribe burned free-of-charge. Forest mastication, where it is practical with Georgia Forestry Commission equipment, is also available under this grant program.

FEMA Mitigation Policy MRR-2-08-01: through GEMA – Hazard Mitigation Grant Program (HMGP) and Pre-Disaster Mitigation Program (PDM).

- 1. To provide technical and financial assistance to local governments to assist in the implementation of long term, cost effective hazard mitigation accomplishments.
- 2. This policy addresses wildfire mitigation for the purpose of reducing the threat to all-risk structures through creating defensible space, structural protection through the application of ignition resistant construction and limited hazardous fuel reduction to protect life and property.
- 3. With a completed registered plan (addendum to the State Plan) counties can apply for pre-mitigation funding. They will also be eligible for HMGP funding if the county is declared under a wildfire disaster.

Georgia Forestry Commission: Plowing and prescribed burning assistance, as well as forest mastication, can be obtained from the GFC as a low-cost option for mitigation efforts.

The Georgia Forestry Commission Firewise Community Mitigation Assistance Grants – Nationally recognized Firewise Communities can receive up to \$5000 grants to help address potential wildfire risk reduction projects. Grant submission can be made through local Georgia Forestry Commission offices or your Regional Wildfire Prevention Specialist.

The International Association of Fire Chiefs (IAFC) and American International Group, Inc. (AIG) offer grants to assist local fire departments in establishing or enhancing their community fuels mitigation programs while educating members of the community about community wildfire readiness and encouraging personal action.

X. GLOSSARY

Community-At-Risk – A group of two or more structures whose proximity to forested or wildland areas places homes and residents at some degree of risk.

Critical Facilities – Buildings, structures or other parts of the community infrastructure that require special protection from an approaching wildfire.

CWPP – The Community Wildfire Protection Plan.

Defensible Space – The immediate landscaped area around a structure (usually a minimum of 30 ft.) kept "lean, clean and green" to prevent an approaching wildfire from igniting the structure.

Dry Hydrant - A non-pressurized pipe system permanently installed in existing lakes, ponds and streams that provides a suction supply of water to a fire department tank truck.

FEMA – The Federal Emergency Management Agency whose mission is to support our citizens and first responders to ensure that as a nation we work together to build, sustain, and improve our capability to prepare for, protect against, respond to, recover from, and mitigate all hazards.

Fire Adapted Community – A community fully prepared for its wildfire risk by taking actions to address safety, homes, neighborhoods, businesses and infrastructure, forest, parks, open spaces, and other community assets.

Firewise Program -A national initiative with a purpose to reduce structural losses from wildland fires.

Firewise Community/USA – A national recognition program for communities that take action to protect themselves from wildland fire. To qualify a community must have a wildfire risk assessment by the Georgia Forestry Commission, develop a mitigation action plan, have an annual firewise mitigation/education event, have dedicated firewise leadership, and complete the certification application.

Fuels – *All combustible materials within the wildland/urban interface or intermix including, but not limited to, vegetation and structures.*

Fuel Modification – Any manipulation or removal of fuels to reduce the likelihood of ignition or the resistance to fire control.

Hazard & Wildfire Risk Assessment – *An evaluation to determine an area's (community's) potential to be impacted by an approaching wildland fire.*

Healthy Forests Initiative - Launched in August 2002 by President Bush (following passage of the Healthy Forests Restoration Act by Congress) with the intent to reduce the risks severe wildfires pose to people, communities, and the environment.

Home Ignition Zone (Structure Ignition Zone) - *Treatment area for wildfire protection. The "zone" includes the structure(s) and their immediate surroundings from 0-200 ft.* Mitigation – An action that moderates the severity of a fire hazard or risk.

National Fire Plan – National initiative, passed by Congress in the year 2000, following a landmark wildland fire season, with the intent of actively responding to severe wildland fires and their impacts to communities while ensuring sufficient firefighting capacity for the future.

National Fire Protection Association (NFPA) - An international nonprofit organization established in 1896, whose mission is to reduce the worldwide burden of fire and other hazards on the quality of life by providing and advocating consensus codes and standards, research, training, and education.

National Wildfire Preparedness Day – Started in 2014 by the National Fire Protection Association as a day for communities to work together to prepare for the approaching wildfire season. It is held annually on the first Saturday in May.

Prescribed Burning (prescribed fire) –*The use of planned fire that is deliberately set under specific fuel and weather condition to accomplish a variety of management objectives and is under control until it burns out or is extinguished.*

Ready, Set, Go - A program fire services use to help homeowners understand wildfire preparedness, awareness, and planning procedures for evacuation.

Southern Group of State Foresters – Organization whose members are the agency heads of the forestry agencies of the 13 southern states, Puerto Rico and the Virgin Islands.

Stakeholders– Individuals, groups, organizations, businesses or others who have an interest in wildland fire protection and may wish to review and/or contribute to the CWPP content.

Wildfire or Wildland Fire – *An unplanned and uncontrolled fire spreading through vegetative fuels.*

Wildland/Urban Interface - The presence of structures in locations in which the authority having jurisdiction (AHJ) determines that topographical features, vegetation, fuel types, local weather conditions and prevailing winds result in the potential for ignition of the structures within the area from flames and firebrands from a wildland fire (NFPA 1144, 2008).

XI. SOURCES OF INFORMATION

Publications/Brochures/Websites:

- FIREWISE materials can be ordered at <u>www.firewise.org</u>
- Georgia Forestry Commission <u>www.georgiafirewise.org</u>

• Examples of successful wildfire mitigation programs can be viewed at the website for National Database of State and Local wildfire Hazard Mitigation Programs sponsored by the U.S. Forest Service and the Southern Group of State Foresters <u>www.wildfireprograms.com</u>

• Information about a variety of interface issues (including wildfire) can be found at the USFS website for Interface South: www.interfacesouth.org

• Information on codes and standards for emergency services including wildfire can be found at <u>www.nfpa.org</u>

• Information on FEMA Assistance to Firefighters Grants (AFG) can be found at <u>www.firegrantsupport.com</u>

• Information on National Fire Plan grants can be found at <u>http://www.federalgrantswire.com/national-fire-plan--rural-fire-assistance.html</u>

• Southern Wildfire Risk Assessment website SouthWRAP_ www.SouthernWildfireRisk.com_

- Fire Adapted Communities <u>www.fireadapted.org</u>
- Ready, Set, Go <u>www.wildlandfirersg.org</u>
- National Wildfire Preparedness Day <u>www.wildfireprepday.org</u>

Appended Documents:

Wheeler County Southern Wildfire Risk Assessment Summary Report (SWRA) Wheeler County Wildfire assessment scoresheets

All files that make up this plan are available in an electronic format from the Georgia Forestry Commission.

GEORGIA FORESTRY



Georgia Forestry Commission 5645 Riggins Mill Rd Dry Branch, GA 31020

1-800-GA-TREES GaTrees.org

The Georgia Forestry Commission provides leadership, service, and education in the protection and conservation of Georgia's forest resources.

An Equal Opportunity Employer and Service Provider